

The City of Seattle

# Landmarks Preservation Board

Mailing Address: PO Box 94649 Seattle WA 98124-4649 Street Address: 700 5th Ave Suite 1700

#### Landmark NOMINATION Application

Nomes	Danahaa Duilding	/ Dangers I wage as
Name:	Donanoe Building	/ Bergman Luggage

Year Built: 1921

Street and Number: 1901-1911 3rd Avenue, Seattle WA 98101

**Assessor's File No.** 197720-1070

**Legal Description:** Lots 10-11, Block 46, Addition to the Town of Seattle, as laid out by A. A. Denny

(commonly known as A. A. Denny's 6th Addition to the City of Seattle), according to

the Plat thereof, recorded in Volume 1 of Plats, page(s) 99, in King County,

Washington; EXCEPT the Northeasterly 12 Feet thereof heretofore condemned in King County Superior Court Cause Number 52280 for widening of 3rd Avenue, as

provided by Ordinance Number 13776 of the City of Seattle.

Plat Name: Denny's A. A. 6th Addition Block: 46 Lot: 10-11

**Present Use:** Retail stores

**Present Owner:** Brooke A. Barnes <u>Owner's representative:</u>

Ed Segat, Continental Properties Inc.

600 108th Ave NE, Suite 1010

Bellevue WA 98004 Phone: (425) 762-0700

Email: ESegat@continentalproperties-inc.com

Original Owner: Estate of Michael Donahoe (Anna Meloy Donahoe, executor)

Original Use: Automobile sales showroom and service garage

Architect: Charles Lyman Haynes

**Builder:** Unknown

Submitted by: David Peterson / Historic Resource Consulting Date: June 8, 2018

217 First Avenue South #4322

Seattle WA 98194

Ph: 206-376-7761 / david@dphrc.com

Reviewed by: Date:

(Historic Preservation Officer)



# Donahoe Building / Bergman Luggage 1901 3<sup>rd</sup> Avenue

Seattle Landmarks Preservation Board

June 8, 2018

# **Donahoe Building / Bergman Luggage** Seattle Landmark Nomination

# **INDEX**

I. Introduction	3
II. Building information	3
III. Architectural description	4
A. Site and neighborhood context	
B. Building description	
C. Summary of primary alterations	
IV. Historical context	7
<ul> <li>A. The development of the neighborhood</li> <li>B. The development of the subject building, and building owners</li> <li>Original owners, Michael and Anna Donahoe</li> <li>Original tenant, Alfred G. Ayerst Inc.</li> <li>Later owners and occupants</li> </ul>	
<ul> <li>C. Comparable buildings</li> <li>Automobile-related buildings in Seattle</li> <li>Small terra cotta store-and-office buildings downtown</li> <li>D. The architect, Charles Lyman Haynes</li> <li>E. Terra Cotta</li> </ul>	
F. Spanish Eclectic style	
V. Bibliography and sources	23
VI. List of Figures Illustrations	25 27-61
Site Plan / Survey	Following
Selected Architectural Drawings	Following

#### I. INTRODUCTION

This report was written at the request of Continental Properties Inc. on behalf of Brooke Barnes, the owner of the property, in order to ascertain its historic nature prior to a proposed major alteration to the property.

This report was written and researched by David Peterson. Unless noted otherwise, all images are by the author and date from March and April 2018. Sources used in this report include:

- Copies of the original drawing set, building permits (including the original building permit), are on file at the Seattle Department of Construction and Inspections (SDCI) microfilm library.
- Newspaper, book, city directories, and maps referencing the property (see bibliography).
- Author's on-site photographs and building inspection.
- Historic photographs of the subject property to assess changes to the exterior to the building, including 1937 tax assessor photographs and images in the Seattle Municipal Archives.
- King County current and historic tax records; the former accessed online, and the latter obtained from the Puget Sound Regional Archives at Bellevue College in Bellevue, Washington.

#### II. BUILDING INFORMATION

Name (historic/current): Donahoe Building / Bergman Luggage

Year Built: 1921

Street & Number: 1901-1911 3<sup>rd</sup> Avenue

Assessor's File No.: 197720-1070

Original Owner: Estate of Michael Donahoe (Anna Meloy Donahoe, executor)

Present Owner: Brooke A. Barnes

Original Use: Automobile sales showroom and service garage

Present Use: Retail stores

Original Designer: Charles Lyman Haynes

Original Builder: Unknown

Plat/Block/Lot: Plat: Denny's A. A. 6th Addition / Block: 46 / Lot: 10-11

Legal Description: Lots 10-11, Block 46, Addition to the Town of Seattle, as laid out by A. A.

Denny (commonly known as A. A. Denny's 6th Addition to the City of Seattle), according to the Plat thereof, recorded in Volume 1 of Plats, page(s) 99, in King County, Washington; EXCEPT the Northeasterly 12 Feet thereof heretofore condemned in King County Superior Court Cause Number 52280 for widening of 3rd Avenue, as provided by Ordinance

Number 13776 of the City of Seattle.

#### III. ARCHITECTURAL DESCRIPTION

# A. Site and Neighborhood context

The subject property is located at the northwest corner of 3<sup>rd</sup> Avenue and Stewart Street in downtown Seattle, at the edge of the Belltown/Denny Regrade neighborhood. The parcel is rectangular in plan, measuring approximately 120 by 108 feet. The site is gently sloped, dropping nine feet from northwest to southeast building corner (for purposes of this report, the 3<sup>rd</sup> Avenue elevation will be considered east). The subject building fills the parcel. There is an alley along the west side or rear of the property. *[See Figs. 1-3 for current and historic maps and photos]* 

To the north, sharing a property line, is a six-story steel-frame and terra-cotta-clad Belltown Self Storage building, constructed in 1928 as a parking garage and designed by Henry Bittman. Also known as the White Garage, the building is a designated Seattle landmark.

To the west, across the alley, sharing a property line, is the fourteen-story Josephinum, a reinforced concrete frame and brick clad apartment building constructed in 1907 as the New Washington Hotel. It is today owned by the Seattle Catholic Archdiocesan Housing Authority, and is a designated Seattle landmark. Also to the northwest, across the alley, is the Moore Theater and Moore Hotel, a seven-story steel-frame building constructed in 1907 and clad in white glazed terra cotta. It is also a designated Seattle city landmark. The property was developed by James Moore, developer of several Seattle neighborhoods and had been on the site of his Hotel Washington, which occupied two blocks. The Moore Theater seats 1,800 persons and is the oldest still-active theater in the city.

To the east, across the street, is the Securities Building, a ten-story steel frame and terra-cotta-clad office building constructed in 1913, with additions in 1925 and 1947. The Securities Building is a designated Seattle landmark. Adjacent to it, northeast of the subject property, is a four-story mixed-use building which houses a Bed Bath & Beyond store with sidewalk access on two floors, due to the grade. The reinforced concrete structure was originally built in 1929 as the two-story Security Public Market, with Art Deco exterior details. In 1951, two floors were added to serve as a parking garage.

To the southeast of the subject property, across the street, is the Macy's Department Store building, constructed in 1929 as the Bon Marche Department Store. Occupying an entire city block, the seven-story Art Deco style masonry building is currently being remodeled to adapt the upper six floors to office space. The building is a designated Seattle landmark.

To the south of the subject property, across the street, is the former Bon Marche parking garage, a nine-story Modern-style reinforced concrete automobile parking garage and retail building constructed in 1959-60. Designed by George Applegarth, it was reportedly only the second garage in the country to utilize a spiral ramp for self-parking, the first being a similar structure by Applegarth constructed in San Francisco in 1955.

Including those mentioned above, below are listed the Seattle designated landmarks within a two block radius:

- Josephinum Apartments (1907-08, Eames & Young) at 2<sup>nd</sup> & Stewart.
- Moore Theater and Moore Hotel (1907, Edwin Houghton) at 2<sup>nd</sup> & Virginia.
- Palladian Hotel (1910, William P. White) at 2<sup>nd</sup> & Virginia.
- Times Square Building (1913-1915, Bebb & Gould) at 4th & Stewart.
- Terminal Sales Annex/Puget Sound News Co. (1915, Bebb & Gould) at 1931 2<sup>nd</sup> Avenue.
- Securities Building (1913, Frank Allen & John Graham Sr.) at 3<sup>rd</sup> & Stewart.
- Terminal Sales Building (1923, Henry Bittman) at 1932 1st Avenue.

- White Garage (1928, Henry Bittman) at 1915 3<sup>rd</sup> Avenue.
- Bon Marche/Macy's store (1929, John Graham Sr.) at 3<sup>rd</sup> & Stewart.

Additionally, the eastern edge of the Pike Place Market Historical District lies two blocks away, along the west side of 1st Avenue between Virginia Street and Pike Street.

For city planning purposes, the subject parcel is zoned DMC 240/290-440 (Downtown Mixed Commercial with an allowed height between 240 and 440 feet), and is located in the Belltown Urban Center Village.

### **B.** Building description

The subject building was constructed in 1921 by Anna Meloy Donahoe as an automobile sales showroom and service garage for the Alfred Ayerst Inc. Ford Automobile dealership (it does not appear to have been used as a storage or public parking garage). Only three years later, the tenant automobile dealership left, and the building was subdivided into separate storefronts for a variety of tenant shops and services, a condition that remains today. [See Figs. 4-35 for current images of the subject building]

#### **Exterior and structure**

The building is a two-story unreinforced masonry building on a concrete foundation with terra cotta cladding on the two primary street elevations (south facing Stewart Street, and east facing 3<sup>rd</sup> Avenue), and red common brick on the alley or west elevation. Interior supports are heavy timber post and beam. The flat, nail-laminated timber built-up roof is hidden from the street by an elaborate terra cotta parapet on the street elevations, and a low parapet on the alley side with a sheet metal parapet cap (as a result of the 2001 Nisqually earthquake, the alley parapet was damaged and later patched; the terra cotta parapet was undamaged but strengthened with anchors). The subject building has no basement.

The building was designed as an enframed commercial block in the Spanish Eclectic style, originally clad entirely in terra cotta. The building structure is organized into six wide window bays along both the south and east primary elevations, measuring approximately 108 and 120 feet respectively. The four center bays of each elevation feature segmented arches at the upper floor, separated from the first floor squared header windows by recessed decorative window panels. The first and last bays of both building corners are strongly emphasized by a raised, curving parapets having decorative finials and other projecting terra cotta details, as well as contrasting window openings as compared to the center four bays. At the end bays, the upper window is squared with projecting header and sill features, while the first floor window features a three-point (or basket-handle) arch. The parapet emphasizes the bay structure, with red tile pent roofs separated by piers at the center four bays. The red tile pent roofs are further emphasized by raised entablature elements punctuated by a center roundel.

Not all of the original terra cotta remains intact. At the first floor southeast building corner, consisting of four bays on the south elevation and two bays on the east elevation, the terra cotta was removed between 1959 and 1961 for the installation of a Modern-style façade for a bank branch. Around 1989, that façade was removed. Today, these bays are finished with cementitious stucco, scored and painted to resemble masonry, which was applied around 1989.

Windows presently are a mix of eras and materials. While not original to 1921, the wood windows at the second floor of the 3<sup>rd</sup> Avenue (east) elevation date to between 1923 and 1937 (probably installed during the 1924 alterations). They are divided into three or four large vertically-oriented panes that

pivot on a central horizontal axis. Original wood multi-light transoms appear to remain intact at the first floor first and second bays along Stewart Street, and at the sixth bay on  $3^{rd}$  Avenue.

Non-original windows are at all other locations. The second floor Stewart Street (south) elevation windows are aluminum and appear to date to the mid-20<sup>th</sup> century, with unequally divided 3-over-3 or 4-over-4 panes, all fixed with two each operable awning-style panes on the lower portion. Storefronts at the first and second bays on Stewart Street below the transoms appear to date from the mid-20<sup>th</sup> century, although the tile bulkhead at the first bay may be original, as it appears to match the typical bulkheads visible in the 1937 tax assessor photograph. All other first floor storefronts on both street elevations date to the late 1980s, or more recent decades, and feature simple transoms somewhat echoing the original window configuration. At the third and fifth bays of the 3<sup>rd</sup> Avenue elevation are non-original decorative wooden doors or brackets which were installed in recent decades as part of a tenant restaurant's improvements.

Both street-facing elevations feature prominent neon signs for tenant Bergman Luggage, as well as a vertically-oriented corner sign with a clock, affixed between the first and second floors. These elements date to the 1990s and are not original.

The alley or west elevation is utilitarian, and features brick arch windows at both floors, many with original metal sash and fretted translucent glass. According to the original 1921 architectural drawings, the first or northernmost bay of the alley was originally a garage opening to a ramp leading to the upper floor. However, this condition was removed in the 1924 alterations, when it was replaced with a freight elevator.

#### **Interior**

The first floor interior spaces have been significantly altered over time to accommodate various tenants. Tax records indicate that ceiling heights are 15 feet at the first floor, and 12 feet 9 inches at the second floor. Original finishes were plaster walls with brick and fir trim, and a concrete floor. Today, finishes include gypsum wall board and contemporary flooring such as vinyl or carpet. Heavy timber interior supports are boxed for fire protection and not exposed.

The second floor interior space is in very poor condition and has not been leased for decades. It is stabilized but not in an occupiable state, following past roof repairs and partially-completed interior partition walls.

### C. Summary of primary alterations

Since original construction in 1921, the subject building has undergone numerous interior alterations, and significant alterations to the exterior storefronts. Permits and historic tax assessor photographs provide information regarding alterations to the building.

There are many historic building permits on file for alterations to the property; most are for minor interior partition alterations, signage, awnings, mechanical work, and the like. Below are those with more significant valuations (in excess of \$10,000):

<u>Permit</u>	<u>Year</u>	<u>Cost</u>	<u>Comments</u>
204311	1921	\$30,000	Build 2-story garage (108x120, mill, public garage)
239656	1924	\$10,000	Divide into stores per plan (loft & stores)
478819	1959	\$15,000	Alter portion of 1st floor (108x120, bank)
487708	1961	\$50,000	Alter main floor of building (bank, stores, offices)
559055	1975	\$30,000	Alter portions of 1 <sup>st</sup> & 2 <sup>nd</sup> floor (F-2 place of instruction)

601109	1982	\$15,000	Alt to int of exist. bank/office/bus school bldg (office)
604332	1982	\$48,000	Alter retail store & est. use as fast-food rest. (rest)

As part of the 1924 alterations to the building to adapt it from an automobile dealership and service garage to multiple retail storefronts, changes were made to the first four bays at the first floor of the south or Stewart Street elevation (visible in 1921 and 1923 Seattle Times newspaper article images). Originally, the first three bays featured smaller window openings than are there now, supported on higher bulkheads. The fourth bay was originally a garage entrance to the rear part of the first floor. According to 1924 architectural drawings and the 1937 tax assessor photo, after 1924 most (but not all) of the bays were outfitted with recessed storefront entries.

Additionally, in 1921—as evidenced by original architectural drawings and the 1921 and 1923 Seattle Times images—all of the upper floor windows, and the first three bays of windows at the first floor on the south elevation, were multi-light. By 1937 (probably as part of the 1924 alterations), these windows were replaced with single-pane windows.

Below is a summary of the primary alterations to the building, since 1924:

- All storefronts at the first floor are non-original, although original first floor wood transoms remain at bays 1-2 along Stewart Street, and at bay 6 on 3<sup>rd</sup> Avenue. (Since 1937)
- Original terra cotta cladding was removed from the first floor level of bays 3-6 on the
  Stewart Street elevation, and bays 1-2 on 3<sup>rd</sup> Avenue elevation, and replaced in 1959-1961
  with a red granite Modern-style façade to serve as a People's National Bank branch. Around
  1989, the present owner removed that Modern façade, and replaced it with the current
  painted stucco finish, scored to appear as masonry.
- Collapse of roof at two locations, and subsequent repairs (c. late 1980s).
- Roof parapet at alley collapsed and removed after Nisqually earthquake. (c.2001)
- No significant interiors remain; all have been altered to suit tenants over time.

#### III. HISTORICAL CONTEXT

#### A. The development of the neighborhood

The subject building, at 3rd Avenue and Stewart Street, is located at the north end of the downtown neighborhood and the south edge of the Belltown/Denny Regrade neighborhood. Both neighborhoods have shaped the development of the site. [See Figs. 36-48 for historic images of the neighborhood]

#### **Downtown**

The original downtown core of Seattle had developed around Pioneer Square, but steep hills to the east resulted in a steady expansion northwestward, primarily along the gentler grade of 1st and 2nd Avenues. Several factors drove this expansion, including the rebuilding of the downtown area following the 1889 Great Fire, and the explosive economic and population growth of the city following the 1897 Alaska Gold Rush—from 43,000 persons in 1890, to 240,000 in 1910 (part of the increased figures due to several expansions of city limits during those decades). Other factors associated with growth in this corridor included the removal of the University of Washington from downtown in 1895 and the development of the Metropolitan Tract there in the following decades; the installation of streetcars along 1st and 2nd Avenues beginning in the 1890s; and the regrading of Denny Hill to the north. 2nd Avenue around Columbia Street developed into the city's banking center around 1900, and 2nd Avenue in the blocks north around Pike Street became home to the

city's major retailers and department stores. 2nd Avenue served as the primary spine through downtown, and became the main route for city parades and festivals.

In the late 1800s, the subject parcel was located at the top of Denny Hill, a large and steeply-sided landmass located north of Pine Street between about First and Seventh Avenues. The parcel was part of the grounds of the enormous Denny Hotel (later known as the Washington Hotel or Hotel Washington) which dominated the hilltop. The hotel was begun in 1890, but not completed until 1903, when it was purchased by James Moore, who also developed Seattle's original Capitol Hill and University District neighborhoods. The hotel property covered two city blocks, from 2nd to 4th Avenues, and from Stewart to Virginia Street. Coming from the south, 3rd Avenue simply stopped at the hotel property and continued on the north side. Denny Hill and the blocks around the hotel were largely residential; period photographs and the 1905 Sanborn map show single family houses, two-and-three story wood-framed flats, row houses, tenements, and small shops with lodgings on upper floors.

Because Denny Hill presented a formidable blockade to commercial expansion northward, its removal had been proposed by civic leaders beginning around 1890. The primary advocate for the regrade was Reginald H. Thomson, who was the longtime City Engineer from the 1890s to 1911 (and again briefly in the 1930s), who sought to encourage development and to improve water and sewage systems in the city. Through regrading, the hill was removed in several phases between about 1905 and 1930, which opened up 2nd through 5th Avenues between Pine and Cedar Streets for development. The Denny/Washington Hotel was demolished by 1905-1906, and the subject site was reduced approximately one hundred feet in elevation.

Regrading dramatically increased land values in the area. Early construction in this newly-improved area resulted in the growth of a retail, shopping, and hotel hub for the city in the 1910s through the 1920s, initially centered between 2nd and 5th Avenues, and particularly along Pine and Pike Streets. There was also an increase of construction of hotels and apartment hotels near the subject site, not only because of the regrade, but also due to continued population growth, the establishment of the nearby Pike Place Market in 1907, and the anticipation of the Alaska-Yukon-Pacific Exposition in 1909. In general, these new structures were larger and constructed of masonry or concrete, rather than wood frame. Additionally, this development also coincided with the popularity of terra cotta as a building cladding element, so many buildings in the area reflect that use of that material. The seven-story Eitel Building (1904, 1906) was the earliest substantial building to be constructed as far north as Pike Street, and was used as offices. Closer to the subject site, only one or two blocks away, were other early, large buildings to be constructed after the Denny Hill regrade, including the sevenstory Moore Hotel and Theater (Edwin W. Houghton, 1907), the fourteen-story New Washington Hotel / Josephinum (Eames & Young, 1907-08), the nine-story Standard Furniture Building (A. W. Gould, 1907-08), and the St. Regis Hotel (1909). However, rarely was the scale of these buildings reached on the blocks north of Virginia Street until several decades later. Behind 2nd Avenue, period photographs show newly leveled, mostly empty blocks available for development.

In 1910, the newly regraded area was proposed as a new Beaux-Arts civic center, the epicenter of which was to be at about 4th Avenue and Blanchard Street, a few blocks north of the subject site. This proposal, called the Bogue Plan, would have relocated the heart of downtown to the regrade district but was soundly defeated at the polls in 1912. Unfortunately, rather than attracting development, the regraded area instead grew slowly for many decades. [See Belltown/Denny Regrade section below].

However, to the southeast of the subject site, the retail and commercial core was closer to the center of downtown and continued to grow and expand into the late 1920s. The announcement by Frederick & Nelson in 1914 that they would construct a new flagship store at 5th Avenue and Pine Street heralded the move of the major retailers and department stores from 2nd Avenue eastward to the Fifth and Pine area. A major nearby project was the construction of the Bon Marche department

store (1929, John Graham Sr., with a multistory addition in the 1950s), filling the block between Stewart and Pine Streets, and 3rd and 4th Avenues.

On 3rd Avenue, the parcels around the subject site were largely built out by 1930. The ornate Beaux-Arts style Securities Building at 3rd & Stewart was designed by Frank Allen and John Graham Sr. and constructed in 1913. Adjacent to the subject building to the north are three buildings, the White Garage (Henry Bittman, 1928, a Seattle landmark), the Kelley-Gorham Building a.k.a. Haddon Hall Apartments (1910), and the Rhodes Brothers/Heiden Building (1920, Victor Voorhees). At the north end of the block is an open, two-level parking garage, built in 1966 on the site of the demolished c.1916 one-story Mutual Film Company building. North of that building, across Virginia Avenue at the northwest corner of 3rd and Virginia, is a two-story commercial building constructed in 1919 as the Bayley Garage, now occupied by Swifty Printing. At the northeast corner of 3rd & Virginia was a modest, one-story c.1920 masonry building constructed as a bus depot (demolished in the 1960s-70s and now a parking lot).

Another major presence in the area was the Security Public Market (1929) across 3rd Avenue from the subject site and adjacent to the Securities Building, which included food stalls, small retailers, and parking on the roof. Two stories of additional parking were added in 1951. Additional parking was constructed mid-block between the market and the Securities Building in the 1960s.

#### Belltown/Denny Regrade

Immediately north of the subject site, beyond Virginia or Lenora Streets, is the Belltown/Denny Regrade neighborhood, which developed independently of the Pioneer Square area.

The term "Belltown" originally referred to the area north of downtown along 1st and 2nd Avenues, between Pine and Denny, but particularly around Bell Street. The later term "Denny Regrade" referred to a larger area cleared by the regrading of Denny Hill, extending eastward to about Fifth Avenue or Westlake.

The Belltown neighborhood north of downtown was originally part of the land claim of early Seattle settler William Nathaniel Bell and his wife Sarah. The claim stretched from Elliott Bay eastward to today's Yale Avenue, and from Pine Street to Denny Way. Within the claim area was an existing Native American semi-permanent winter settlement around the beach at the foot of Bell Street, which included longhouses over one hundred feet in length.

Although Nathaniel Bell, his wife, and four children were among the members of the original pioneering Denny party which arrived at Alki in 1851, they left for California a few years later, in 1856, after their cabin was burned during the brief skirmish with Native American locals known as the "Battle of Seattle." Sarah Bell died in 1856 after the move, and Bell only returned briefly to Seattle in the 1860s to plat his land. In 1870, he and his son Austin—who had been born in Seattle during the five years the family resided there—moved permanently back to encourage the development of his properties, which had lagged behind the development of the Pioneer Square area. Part of the reason for the slow development of Bell's properties was due to the steep grade of First Avenue (then called Front Street) and 2nd Avenues over Denny Hill, which separated the area from downtown to the south.

Nevertheless, by 1880, Belltown had more than fifty houses, at least two churches, a two-room school, and a grocery store. In 1884, the neighborhood was significant enough to be included in Sanborn fire insurance maps, and the neighborhood could boast the two-story Denny School at Fifth Avenue and Battery Street, Bell's own Bellevue Hotel at First and Battery, and many more houses and duplexes. On the waterfront below 1st Avenue were two barrel manufactories, two wharves, a shipyard, sawmill, furniture company, and additional workers' cottages.

In 1887, Nathaniel Bell died. His son, Austin, hired architect Elmer Fisher to design the five-story Austin Bell Building, next door to the Bellevue Hotel, which was completed by his wife after Austin

Bell's death in 1889. That same year, Fisher also designed the four-story Odd Fellows Hall (now the Barnes Building) next door to the Austin Bell Building, as well as the Hull Building across the street. These buildings served as the core of a three-block long commercial area along 1st Avenue between Battery and Lenora. Fisher would go on to design numerous structures in the Pioneer Square area following the great Seattle fire, which also occurred in 1889. The cluster of these substantial, multistory, relatively ornate structures, on the other side of Denny Hill from the urban core that had developed in the Pioneer Square area, helped to give the Belltown area a distinct identity, although commercial growth remained modest. The largest other nearby structure was the Denny (later Washington) Hotel, at the top of Denny Hill around Stewart Street and 3rd Avenue.

In 1889, the first electric streetcar service to Belltown was installed along 2nd Avenue, extending from James Street to Denny Way. In a few years, additional lines would run down First and Fifth Avenues, connecting the neighborhood to the expanding city. By the final years of the 19th century and into the early 1900s, Belltown was a well-developed but low-density residential area, with a mix of housing types available to all income levels and social levels. Options in the neighborhood included single family homes, duplexes, triplexes, rowhouses, apartment hotels, boarding houses, worker's hotels, rooming houses, and tenements.

After the regrading of Denny Hill was completed to 5th Avenue by about 1910, the Belltown/Regrade area north of the subject site grew slowly compared to other parts of downtown. Following the economic slowdown associated with World War I, there was a flurry of two- to four-story apartment and commercial building construction in the 1920s. Affordable apartment buildings convenient to downtown were an attractive option for single women, who were increasingly entering the workforce at that time due to changing social and economic conditions. In 1923, the institution of a new city zoning code had the result that higher buildings were encouraged downtown, but not in the Belltown/Regrade area, which was designated "Commercial" and remained relatively low-density. One- and two-story commercial buildings in the neighborhood continued to cater to light industrial or heavy commercial businesses—such as printers, suppliers, garages and other services related to the growing automobile business, and even the film distribution industry—all of which benefited from proximity to downtown but without the expensive land costs or congestion. Belltown was the center of Seattle's taxicab business and touring companies. In this climate the subject building was constructed, in 1921.

Very little residential construction occurred in the neighborhood during the economic downturn of the 1930s and during the material-rationing war years of the 1940s. Much of the existing housing stock deteriorated. The parts of Belltown west of 3rd Avenue were considered comparable to Seattle's "Skid Road" in Pioneer Square. Dwelling units there were among the oldest and most crowded in the city, and consisted of worker's cottages and cheap hotels often with no private toilet or bath. The area population had a high percentage of older and unemployed males. East of 3rd Avenue, conditions were better, due to the numerous relatively new brick apartment buildings that had been built there in the 1920s after the regrade, and which were more likely to be occupied by female clerical and sales force workers employed downtown. However, the local economy improved during the war years, in part due to Boeing and other defense-related jobs, and Belltown was well situated to provide housing and entertainment for servicemen, waterfront workers, and defense workers.

In the post-war years of the 1940s and 1950s, local and national economic and housing trends emphasized the growth of the suburbs rather than city centers, and accommodating the automobile. Belltown continued to be largely seen as a service area to support downtown. Between 1952 and 1954, the Battery Street tunnel was constructed in a cut-and-fill fashion in order to connect the c.1930s Highway 99/Aurora Avenue with the newly-completed Alaskan Way Viaduct along the downtown waterfront. In 1957, a new zoning ordinance designated Belltown as a "General Commercial" area, which had the effect of discouraging new housing. The waterfront area continued to be classified as a manufacturing zone, as it had long been, which encouraged continuing construction of small warehouses and additional light industrial buildings in the neighborhood.

By the 1960s, parking lots were a common feature in Belltown, driven in part by the downtown commercial core to the south, and the construction of the 1962 Century 21 Exposition (later the Seattle Center) at the north end of the neighborhood. The easternmost part of Belltown, between Fifth Avenue and Denny Way, had become characterized by numerous car lots and automobile dealerships after remaining undeveloped for many decades. Suburban-style motels with expansive parking lots also developed in this area, in anticipation of the fair. The construction of the abovegrade monorail to connect downtown with the world's fair exposition grounds further emphasized Belltown as a place to move through, rather than a destination in itself.

The perception of Belltown as a service area to support downtown was further emphasized by a proposed comprehensive plan adopted by the city council in 1963, known as the Monson Plan. To stave off the increasing possibility of businesses fleeing downtown for the suburbs, the scheme emphasized automobile access and parking. It proposed (among other things) surrounding downtown with high-speed ring roads through Belltown, and a large parking/office structure to replace a demolished Pike Place Market. Public resistance to and rejection of the plan, and to similar citywide proposals in the 1970s, led to a movement to establish the local historic preservation program in 1973 and the protection of the Pike Place Market, Pioneer Square, and other areas.

In the early 1970s, Belltown continued to be marked by deteriorating worker hotels and other housing built earlier in the century. A major fire in a Belltown apartment building called the Ozark Hotel led to stricter fire safety regulations in the city, including mandatory sprinkler systems above the ground floor. An unexpected result was that rather than upgrading, some building owners simply closed off upper floors and left them empty, resulting in increased numbers of persons left without housing they could afford. However, encouraged by new 1974 and 1985 city development plans for downtown and the regrade area, several non-profit agencies using federal and local housing funds began acquiring and restoring more than twenty buildings in the neighborhood for use by low and moderate income renters. New low-income housing was constructed as well, supported by social service agencies which established their facilities in Belltown and which remain to the present day. Also in the 1970s, large construction projects of the scale intended after the regrading efforts ended around 1930 were finally built. These included high-rise private condominiums, high-rise housing owned by the Seattle Housing Authority, and several office towers. Such major construction continued through the 1980s and to the present day.

The increase in housing activity supported an increase in commercial activity in the area in the 1970s through the 1990s. Many of the existing, lower-scale buildings of the past retained relatively inexpensive rents, which attracted artists, musicians, restaurants, clubs, galleries, cafes, and small shops to the area. In 1994, the Belltown/Regrade neighborhood was designated an urban center to encourage increased density.

#### B. The development of the subject building, and building owners

The subject building was constructed in 1921 as a an automobile sales showroom and service garage at the northwest corner of Stewart Street and 3<sup>rd</sup> Avenue, for Anna Meloy Donahoe.<sup>1</sup> [See Figs. 49-54 for historic images of the subject building and building owners/occupants]

Prior to that time, from 1890 to 1905, the entire two blocks from Virginia to Stewart Streets, and from 2<sup>nd</sup> Avenue to 4<sup>th</sup> Avenue (including the subject site) was a single site atop Denny Hill,

 $\textbf{\textit{David Peterson/historic resource consulting} - Seattle\ Landmark\ Nomination - Donahoe\ Building/Bergman\ Luggage\ - June\ 8,\ 2018$ 

<sup>&</sup>lt;sup>1</sup> King County Tax Assessor records, and the listing for the subject property in the Seattle Department of Neighborhoods Historic Resources Survey database, erroneously state that the subject building was constructed in 1916. The correct 1921 date is based on the building permit and Seattle Times newspaper accounts.

occupied by the enormous Washington (a.k.a. Denny) Hotel. The hotel had originally been developed by a group of owners which included Arthur Denny (who donated the land), but construction on the partly-completed hotel stalled until it was purchased by major Seattle developer James A. Moore in 1903. The hotel was finally completed later that year, but it and Denny Hill ultimately succumbed to ongoing efforts by political and business forces to remove the hill to facilitate the expansion of the central business district northward.

By 1906, the hotel was demolished, and the site including the subject parcel had been lowered approximately 100 feet as part of the Denny Regrade work.<sup>3</sup> At the same time, the 3<sup>rd</sup> Avenue right of way, which abuts the subject site, and the alley at the rear, were cut through to connect to the street grid north of Virginia Street. After the regrade, the parcels across the alley facing 2<sup>nd</sup> Avenue were more quickly developed, as early as 1906 and into the 1910s. In an atmosphere of frenetic real estate activity city-wide, Moore began to sell off portions of the former hotel property. In January 1906, it was announced in the Seattle Times with a banner headline that Moore had sold the double corner lot at 2<sup>nd</sup> & Stewart to a St. Louis concern led by J. E. Chilberg and J. C. Marmaduke for \$200,000, for the construction of the New Washington Hotel (today known as the Josephinum Apartments). Work began immediately on the luxury building, which initially was modeled after the recently-constructed Hotel St. Francis (Bliss & Faville, 1904) in San Francisco, California. 4 The architects of the New Washington Hotel were Eames & Young of St. Louis, who had just completed the design and construction of the Alaska Building (1904) at 2<sup>nd</sup> Avenue and Cherry Street in Seattle, which was also developed by Chilberg and Marmaduke. While the New Washington was under construction, titanic regrading efforts continued just behind the site, including the subject parcel. Despite a four-month delay due to insufficient availability of building materials, the hotel was completed and opened to the public in October 1908.5

At the same time, Moore was building his Moore Theater and Hotel (Edwin Houghton, 1907) on  $2^{nd}$  Avenue adjacent to the New Washington Hotel, and the Benjamin Franklin Hotel (Edwin Houghton, 1908, also known as the Washington Hotel Annex, destroyed) near the southeast corner of  $2^{nd}$  and Stewart.

In April 1907, in the middle of this surrounding building activity, the subject parcel was sold by James Moore to Michael Donahoe for \$165,000.6

#### Original owners, Michael and Anna Donahoe

Michael Donahoe was a wealthy real estate investor who had just moved to Seattle with his wife Anna Meloy Donahoe in late 1906, a few months after leaving their former home San Francisco, California, following the devastating earthquake which struck there on April 18, 1906.

Michael Donahoe was born in Marathon, New York, thirty miles north of Binghamton at the southeast edge of the Finger Lakes district, in 1861. His parents, Thomas S. and Catherine McMahon Donahoe provided a comfortable upbringing, and Michael attended public schools there. As a young man in Marathon, he became interested in railroad work. In 1886, at age 25, he moved to Butte, Montana, to work as the joint agent of the Northern Pacific, Union Pacific, and Montana Union railways. Impressed with his work, Marcus Daly—the multimillionaire owner and developer of the Anaconda copper mines near Butte—hired Donahoe in 1888 to serve directly under him as his assistant general manager for the huge mining company. Donahoe served in this

<sup>&</sup>lt;sup>2</sup> "To Open Denny Hotel," Seattle Times, February 8, 1903, p. 16.

<sup>&</sup>lt;sup>3</sup> "New hotel ready to receive guests," Seattle Times, October 18, 1908, p. 25; and Williams, p. 156.

<sup>&</sup>lt;sup>4</sup> "New hotel will be built," Seattle Times, January 11, 1906, p. 1.

<sup>&</sup>lt;sup>5</sup> "New hotel ready to receive guests," Seattle Times, October 18, 1908, p. 25.

<sup>&</sup>lt;sup>6</sup> "Many big sales of realty are made," Seattle Times, April 26, 1907, p. 1; sales price cited in "Selling of outlying additions and close-in acreage is feature of realty market," Seattle Times, May 12, 1907, p. 30.

<sup>&</sup>lt;sup>7</sup> "Donahoe, Michael," in Stoddard, p. 441.

capacity until Daly's death in 1900, during which time he "made a fortune." In the 1890s, Donahoe also became vice president and general manager of the Butte, Anaconda, and Pacific railway, and helped establish two banks in Butte and Anaconda. While living in Montana, Donahoe married Anna Meloy, a native of Shulsberg, Wisconsin (a village in the lead-mining region of southwest Wisconsin, near Galena, Illinois) in 1892, and began to raise four children. 9

After Daly's death in 1900, Michael and Anna Donahoe moved to San Francisco in the early 1900s, where Donahoe pursued investments and real estate projects. In 1905, Donahoe was listed in a San Francisco city directory as a "capitalist," with an office in the Claus Spreckles Building on Market Street (a.k.a. Call Building, built in 1898 as one of the first skyscrapers in that city, at 20 stories). The Donahoe family resided at 3311 Jackson Street, in the Presidio Heights neighborhood. <sup>10</sup>

The great San Francisco earthquake in April 1906 did not topple the Claus Spreckles Building, but the structure was gutted by fire, and Donahoe presumably lost everything in his office. Most of the business district of the city was in ruins, and Donahoe's four young children (Henry, Charles, Kathleen, and Walter) were aged between 5 and 12. Within a few months, the Donahoe family moved to Seattle. No obvious reason for the Donahoes choosing Seattle could be identified for this report (such as joining family members already there); however, the city at that time was booming, and would have offered ample opportunities for Donahoe's real estate interests. In Seattle, they resided at 911 17<sup>th</sup> Avenue E., in James Moore's newly developed Capitol Hill neighborhood. Donahoe retained an office in the Central Building, at 3<sup>rd</sup> Avenue and Columbia Street.

As previously described, Donahoe purchased the subject property in April 1907. In June 1908, a newspaper article stated that Donahoe was waiting to assess the speed of regrading work to determine how to improve the property: "If it [the regrading] is to be put through promptly, said Mr. Donahoe, a structure will be erected to cost considerably more than a quarter of a million dollars. If the regrade is to be dragged over a long period it will not be expedient to put up the same class of building nor for the same purposes." As of mid-November 1908, 3<sup>rd</sup> Avenue between Pine and Stewart Streets was still being graded. Donahoe's intent for the site or type of building is unknown, but the proposed \$250,000 construction cost at the time would have reflected a substantial expenditure. Little additional useful information could be found about the site or the Donahoes until 1910.

On June 28, 1910, Michael Donahoe died suddenly at age 49 while visiting Rochester, Minnesota. <sup>13</sup> Donahoe's will appointed Anna as the executor of his estate, and left everything to her and their children. The estate involved California property alone valued at \$700,000 (about \$18,000,000 in today's dollars), including an unimproved commercial lot and residential lot in San Francisco, and 253 unimproved acres in Kern County near Bakersfield. <sup>14</sup> In Seattle, additional estate properties included the subject parcel, as well as presumably their house, and may have included other unknown property. After her husband's death, she was described as "one of

\_

<sup>&</sup>lt;sup>8</sup> "Deserted wife's tale moves Seattle widow," Seattle Times, December 14, 1910, p. 13.

<sup>&</sup>lt;sup>9</sup> "Donahoe, Michael," in Stoddard, p. 441.

<sup>&</sup>lt;sup>10</sup> Crocker-Langley San Francisco Directory, 1905, p. 595.

<sup>&</sup>lt;sup>11</sup> "Building will cost \$250,000—M. Donahoe to improve northwest corner of Third Avenue and Stewart Street with fine structure," Seattle Times, June 5, 1908, p. 2.

<sup>&</sup>lt;sup>12</sup> "Harmonious work in regrading," Seattle Times, November 15, 1908, p. 7; and Williams, p. 149.

<sup>&</sup>lt;sup>13</sup> "Deserted wife's tale moves Seattle widow," Seattle Times, December 14, 1910, p. 13. No obituary for Michael Donahoe could be located for this report.

<sup>&</sup>lt;sup>14</sup> "Donahoe leaves an estate of \$700,000," San Francisco Call newspaper, Vol. 108, No. 94, September 2, 1910; and "San Francisco court holds tight to cash," Seattle Times, September 28, 1910. The value of the estate would be equal to about \$18,000,000 in 2017, adjusted for inflation, according to the Federal Bureau of Labor Statistics Consumer Price Index inflation calculator at www.bls.gov/data/inflation\_calculator.htm.

Seattle's richest and most charitable women." <sup>15</sup> (Anna Donahoe acted as manager or trustee of the estate her entire life, later assisted by her children. After her husband's death, she resided in the Madison Park neighborhood at 824 36<sup>th</sup> Avenue East. She was active in the numerous local social welfare and arts philanthropies, and was one of the ten founders of the Seattle Catholic Women's' Child Welfare League, today known as Advocacy and Caring for Children. She died in Seattle in 1936 at age 72). <sup>16</sup>

By the early 1910s, substantial but spotty construction continued to be built around the subject site. The six-story Kelly-Gorham /Haddon Hall Building on the same block was completed in 1910, and the ornate, ten-story Securities Building was constructed in 1913 across the street, but the subject site remained undeveloped.

Nine years after Michael Donahoe's death, movement to improve the subject property finally began. In 1919, a building permit was issued for the erection of a billboard on the empty lot. Later that year, a permit was issued for the construction of a small service station (probably a small building with fueling canopy), and another in 1920 for the addition of a small office measuring 10 by 20 feet in plan; but these may not have actually been built. <sup>17</sup> At the time, there were numerous automobile-related buildings and services in the vicinity, particularly in the 2000 block of 3<sup>rd</sup> Avenue immediately to the north.

In June 1921, building permits were issued for the construction of the subject building, a two-story terra-cotta clad automobile sales and garage building measuring 108 by 120 feet, valued at between \$30,000 and \$55,000 (according to permits and news accounts), for Anna Meloy Donahoe. Permits listed the architect as Charles Haynes, but the builder is unknown. A news article stated that the work was to start July 1, with occupancy by October 1.

The tenant was to be Alfred Ayerst Inc., Ford automobile dealers, which secured a ten-year lease. Architectural drawings show that the first floor was to be used as a sales floor, with offices and a stock room along  $3^{\rm rd}$  Avenue, and a sales room occupying two bays each of storefront at the corner of  $3^{\rm rd}$  and Stewart Street. The rear two-thirds of the first floor was used as a work shop and service area, with automobile access through the fourth bay on the Stewart Street elevation. The upper floor was used as an automobile storage garage (presumably used primarily by the dealership), and was accessed from the alley by ramp to the second floor from the first (northernmost) bay on the alley elevation.  $^{18}$ 

The building was completed by October 23, 1921—a period of only four months. <sup>19</sup> Also completed by that date were a row of one-story terra-cotta-clad store buildings (no longer extant) adjacent to the Securities Building, across the street from the subject site, reflecting the lower-scale kinds of investments being made in the vicinity compared to the more expensive highrise buildings to a decade before. <sup>20</sup>

#### Original tenant, Alfred G. Ayerst Inc.

Little information was available regarding Alfred Godfrey Ayerst. Census records show that he was born in 1880 in Iowa, the youngest of six children to Edward and Eugenie Ayerst, both Canadian by birth. The family appears to have moved to Seattle in the 1890s; Alfred appears in Polk's Seattle city directory in 1898 listed as a high school student, and in 1899 as a clerk for the Pacific Postal Telegraph Cable Company. In 1907, he is listed as a partner with his father in Ayerst

 $\textbf{\textit{David Peterson/historic resource consulting} - Seattle\ Landmark\ Nomination - Donahoe\ Building/Bergman\ Luggage\ - June\ 8,\ 2018$ 

<sup>&</sup>lt;sup>15</sup> "Deserted wife's tale moves Seattle widow," Seattle Times, December 14, 1910, p. 13.

<sup>&</sup>lt;sup>16</sup> "Mrs. Ann [sic] Meloy Donahoe passes," Seattle Times, August 3, 1936, p. 19.

<sup>&</sup>lt;sup>17</sup> A 1921 news article describes the site as still being vacant: "New building planned," Seattle Times, June 26, 1921, p. 12.

<sup>&</sup>lt;sup>18</sup> "New building planned," Seattle Times, June 26, 1921, p. 12.

<sup>&</sup>lt;sup>19</sup> "Seattle building program downtown four millions; major projects under way or completed show uptrend," Seattle Times, October 23, 1921, p. 18.

<sup>&</sup>lt;sup>20</sup> "Seattle building program downtown four millions; major projects under way or completed show uptrend," Seattle Times, October 23, 1921, p. 18.

& Ayerst, a real estate loan and insurance company. In 1910, he is listed as a salesman for the Polson Implement Company, and 1910 census records show that by that time he was married to his wife Lucy, with a son Alfred Jr.

Around 1910 or 1911, Ayerst began working in the automobile business, a relatively new field (automobiles began to make an appearance in Seattle around 1905). In 1912, Ayerst was a sales manager for the F. H. Bardshar company, the western Washington distributor for Stevens-Duryea, Cole, and Maxwell brand automobiles. The company was located at 1107 East Pike Street, and Ayerst and his family resided at 2834 Boylston Avenue North. In 1913, Ayerst began a career as a salesman for the Ford Motor Company. By 1918, he had his own Ford dealership, located at 1830 Broadway at the southeast corner of East Denny Way in the Capitol Hill neighborhood.

In 1921, the subject building appears to have been constructed specifically for Ayerst's new dealership "as probably the most modern and completely equipped Ford establishment in the Northwest," and Ayerst occupied the building in December of that year. <sup>21</sup>

However, Ayerst occupied the building only a few months and was bought out in February 1922 by William L. Hughson, "one of the biggest automobile dealers in America," whose firm was originally established in San Francisco in 1903 as the very first Ford dealership in the nation. <sup>22</sup> Hughson already had Ford agencies in Portland, Oregon, and California locations in San Francisco, Oakland, Los Angeles, and San Diego, with over nine million dollars in gross sales for 1921. <sup>23</sup> Hughson's first Seattle location was established in 1917 at 500 East Pike Street, at the northeast corner of Summit Avenue, which they vacated in April 1922 when they moved to the subject building.

After the buy-out, Ayerst entered into a partnership in October 1922 with another Seattle automobile businessman, L. M. Cline, to establish a Rickenbacker Automobile dealership at 1830 Broadway, which operated there until about 1927. <sup>24</sup> Census records and city directories indicate that Ayerst moved to San Francisco by 1930, where he established a company as a manufacturer's agent with his son. Ayerst was living in Alameda, California by 1940, and died there in 1948 at age 68.

Hughson's Ford dealership occupied the subject building for less than two years, leaving for reasons which could not be discovered for this report. The firm had apparently vacated the subject building around late December 1923. <sup>25</sup>

#### Later owners and occupants

In 1924, the subject building was remodeled into a loft-and-stores occupancy, divided into smaller, separate storefronts to accommodate multiple tenants, as evidenced by building permits, architectural drawings, and related news accounts. The architect of the remodel was again Charles L. Haynes, architect of the original building.

Storefronts were addressed 214-218 Stewart Street and 1901-1911  $3^{\rm rd}$  Avenue; the second floor was addressed as 1905-1/2 or 1905. Occupants between 1924 and 1938 are difficult to identify, but beginning in 1938, reverse listings in Polk's city directories show a wide range of tenants over the

 $\textbf{\textit{David Peterson/historic resource consulting} - Seattle\ Landmark\ Nomination - Donahoe\ Building/Bergman\ Luggage\ - June\ 8,\ 2018$ 

<sup>&</sup>lt;sup>21</sup> "Ford agency bought," Seattle Times, February 26, 1922, p. 10.

<sup>&</sup>lt;sup>22</sup> "Who was the first Ford Motor Company dealer?," Frequently Asked Questions, The Henry Ford museum, Collections and Research, December 8, 2017, http://askus.thehenryford.org/faq/210637.

<sup>&</sup>lt;sup>23</sup> "Ford agency bought," Seattle Times, February 26, 1922, p. 10; and "Firm has birthday—Hughson Co. celebrates its twentieth anniversary," Seattle Times, January 28, 1923, p. 20.

<sup>&</sup>lt;sup>24</sup> "Rickenbacker Six here," Seattle Times, October 29, 1922, p. 21. The Rickenbacker brand was a Detroit-based automobile company developed and headed by Eddie Rickenbacker, who had previously attained fame as a World War I flying ace. Rickenbacker was later head of Eastern Airlines.

<sup>&</sup>lt;sup>25</sup> The departure of the Hughson firm is referenced in "Electric appliance firm in new quarters," Seattle Times, February 1, 1924, p. 20.

years, including retail shops or services, a restaurant, and grittier "heavy commercial" trades such as plumbing suppliers or printers. By at least 1935, architectural drawings and permits show that the second floor was subdivided for use as a church meeting room and larger classroom or office spaces.

Tenants for the following years beginning in 1938 (when reverse listings become available in Polk's Seattle directories) through 1996 (the last year of Polk's Seattle directory publication) are listed below, as an example of the occupants over time. Some tenants may have occupied multiple storefronts, and for some years there were no listings for the address:

1938: 214 – Appliance Parts & Service, electrical supplies

216 – Postal Telegraph-Cable Company

218 – J. D. Day & Co., notary

1901 – Doner Piano Company

1903 – U-Paint-M Furniture, furniture dealers

1905 - Vacant

1905-1/2 - Puget Sound Tent & Duck Company

Business & Professional Women's Club

Unity Society of the Northwest

Paul M. Rigby (Unity Society)

1907 – Kohler Company, wholesale plumbing supplies

1911 – Drew & Tomlinson, printers

<u>1948:</u> 214-216 – [No listing]

1901 - Doner Piano Company

1903 – Kerns Music Center, instruments

1905 – G. R. Davis, chiropodist

1905-1/2 - Western Electric Company (auditing department)

1907 – Kohler Company, plumbing supplies

1911 – Seattle Artificial Limb Company

1958: 214-216 – Appliance Parts & Service, electrical supplies

1901 – Doner Piano Company

1903 – Oriental Bazaar, gifts

1905 – Peterson Business School

Nancy Taylor Charm School

1907 – Kohler Company, plumbing supplies

1911 - Stam Leo Company orthopedic supports

1968: 214 - Vacant

1903 – People's National Bank of Washington

1905 – Automation Institute

Peterson School of Business Nancy Taylor Charm School

1907 – The Bon Marche sales audit department

1978: 216 – Copy Mart

1903 - People's National Bank of Washington

1905 – ITT Peterson School of Business

1907 – ITT Computer Institute (sub ofc)

1988: 214 – Plumage hair styling

216 – Vacant

1901 – Magazine City retail magazine store

1905 - Vacant

1907 - Vacant

1909 – Michi Tempura & Teriyaki restaurant

1996: 214 – Mirnaluz

216 – Café Moscow

1901 – Bergman Luggage

1907 - U-Frame-It

1909 – Isabella Ristorante

In 1959 and again in 1961, permits were issued for alterations to the subject building to accommodate a People's National Bank branch at the corner of 3<sup>rd</sup> and Stewart. Four window bays along Stewart and two along 3<sup>rd</sup> Avenue at the first floor level were significantly altered with the installation of a Modern-style red granite storefront, designed by Seattle architects McClelland & Osterman. The work involved the removal of the original terra cotta cladding and original windows, although the window openings do not appear to have been altered.

The property remained in the Donahoe family until 1984, when it was sold to Brooke A. Barnes, the present owner. At that time, the building was in poor condition and the entire upper floor had not been occupied for years. According to Barnes, part of the roof at the alley had fallen in, and had to be rebuilt before the property sale could close. Shortly thereafter, a portion of the roof at the southwest building corner also fell in, during permitted demolition and framing work to improve and make occupiable the upper floor. Structural beam ends were found to be rotten, resulting in the city requiring a complete seismic renovation. Unable to perform that work at the time, Barnes instead closed off the upper floor, and it remains unoccupied at present. At street level, Barnes removed the People's National Bank storefronts (the branch closed around 1989), and stuccoed the locations where terra cotta had been removed for the People's National Bank storefront, scoring lines to create the appearance of masonry.

Today, the building is occupied by a bar/restaurant at the first and second bays on the Stewart Avenue side, and Bergman Luggage at the corner of  $3^{\rm rd}$  and Stewart. A vacant former restaurant space is located on the north end of the  $3^{\rm rd}$  Avenue side. The prominent Bergman Luggage exterior neon signage dates to the early 1990s, when Bergman moved into the space.

#### C. Comparable buildings

#### Automobile-related buildings in Seattle

The subject building was constructed in 1921 as an automobile sales showroom and service garage for the Alfred Ayerst Inc. Ford Automobile dealership. It does not appear to have been used as a storage or public parking garage. [See Figs. 55-61 for images of comparable buildings]

The first automobile sold in Seattle in 1905, but at that time automobiles were primarily owned by the wealthy, whose homes were centered around the affluent First Hill and Capitol Hill neighborhoods. Most people still relied on walking, streetcars, or horse-drawn vehicles for transportation. But Seattle's population in the early 20<sup>th</sup> century was growing exponentially, and automobile purchases grew with it, due to increased familiarity with the new technology and increasingly moderate prices. In 1900 the Seattle population was 80,761. By 1910 the population had nearly tripled to 237,194 (in part due to several 1907 annexations, as well as new arrivals to the

city) and to approximately 327,000 in 1920.<sup>26</sup> The period from 1910 to 1920 was also marked by significant economic growth in the area and commercial development downtown. Delivery trucks began to replace horses and wagons as an important part of commerce.

After 1905, the Pike-Pine-Broadway area, uphill from downtown between First Hill and Capitol Hill, began to develop into an early "Auto Row." The area was characterized by numerous dealerships, auto repair shops, parts suppliers, paint shops, parking garages, used car dealers, and the like; often several of these uses were combined within single buildings.

Dealerships would have been the most prominent buildings in the Auto Row area, usually located at the most visible locations and in ornate, architect-designed buildings. The building type housing these dealerships were generally fire-resistive construction of concrete or brick, two to four stories tall, with large high-ceiling showroom or garage spaces on the first floor along the street elevation, and parking on upper floors accessed by ramps or large elevators. These buildings were often built from lot line to lot line to enclose as much space as was economical, with heavy timber interior framing, concrete beams, or steel trusses for roof support, in regular repeatable bays. Support spaces were generally at the back, or on upper floors. Where constructed, basements were often used for storage and warehousing.

As with the subject building, architects often employed architectural glazed terra cotta, or brick with terra cotta ornament, as exterior cladding. Examples in the Pike-Pine area include the three-story White Motor Company (Julian Everett, 1918) sales and service building at 11th Avenue and Pine Street, today a designated Seattle landmark; the Packard Automobile dealership (Louis Svarz, 1920, altered) at Pike Street and Melrose Avenue, which today houses a Starbucks coffee roastery; and the Boone & Company Pontiac dealership (1925, altered) at Pine and Broadway, now a retail/office building.

At the beginning of the 20<sup>th</sup> century in Seattle, automobiles were purchased from local distributors after selecting a model from an auto show, a showroom, or from literature. The vehicle would be delivered months later. Unlike today, there were a wide range of manufacturers competing for market share—not only Ford and Chrysler, but now-departed brands like Paige, Federal, Menominee, Chalmers, Saxon, Bauch-Lang Electric, Seldon, Mitchell, Hupmobile, Pierce-Arrow, Case, REO, Willys-Overbrand, Peerless, Packard, Studebaker, and others.<sup>27</sup>

By the 1920s, nearby Westlake Avenue between downtown and Lake Union had become the second "Auto Row" in the city, following the first one which developed along Pike and Pine Streets on Capitol Hill in the years after 1905. Westlake Avenue had attracted a number of automobile-related buildings, including the O. M. Gaudy Company dealership (1925), the Durant Motor Building (1928), and the Firestone Tire Building (1929). While automobile dealer showrooms were often ornate buildings, automotive service buildings were often low-key. The most elaborate in that area were the terra cotta Ford McKay building (1922, altered) and the adjacent Pacific McKay dealership (1925, altered), which are today Seattle designated landmarks. By 1939, there were approximately forty automobile-related businesses (sales or service) on the twelve blocks of Westlake Avenue between Stewart Street and Lake Union. 28

Although the subject building does not appear to have been used as a public parking garage, by the 1920s, the automobile was common enough that parking was an issue downtown. During that period, surface lots and garages began to be seen as a necessity, and began to appear in or near

<sup>&</sup>lt;sup>26</sup> Ochsner, Shaping Seattle Architecture, pp. xviii-xxxii.

<sup>&</sup>lt;sup>27</sup> Sheridan, p.27; BOLA, p.5.

<sup>&</sup>lt;sup>28</sup> Lake Union Cybertour, HistoryLink, 2014.

downtown, often with a small gas station building on site.<sup>29</sup> Larger parking garages holding hundreds of automobiles, following the model of multi-story automobile-related structures already developed in the prior decade, began to be built downtown as single-purpose structures, often near high-density office or retail areas. Some built in the 1920s were located in the newly-available and less expensive Belltown land cleared by the several phases of the Denny Hill regrades. An ornate example of this kind of garage is the six-story White Garage (Henry Bittman, 1928), today known as Downtown Mini Storage, next door to the subject site at 1915 3<sup>rd</sup> Avenue. (By the 1950s, new buildings downtown began to be designed with integral parking within the structure, to accommodate the now-ubiquitous automobile and the growing trend of automobile commuting to the downtown core from suburban neighborhoods).

In the Depression years of the 1930s, many auto sales and service businesses in the city closed. In the postwar years of the late 1940s and 1950s, dealerships moved to expansive outdoor lots and new buildings at the edges of Seattle's city limits as they followed suburban development. In the old Auto Row areas of Pike-Pine and Westlake, many former automotive-related concrete, masonry, and heavy-timber structures were adapted after the 1970s to residential, retail, entertainment, and institutional uses.

#### Small terra cotta store-and-office buildings downtown

The subject building was constructed in 1921 as an automobile showroom and service garage downtown, although that use did not last, and the building was remodeled into a store-and-office building in 1924. During the 1910s and 1920s, numerous low-scale, terra cotta clad, store-and-office buildings were constructed in downtown Seattle. Generally two stories, these structures had retail at the first floor and offices or other uses at the upper floor. Although low-scale, the development model for these structures was apparently lucrative. Terra cotta was used because it was fireproof, was relatively lightweight for the building structure to support, and offered a highly ornamental building façade for the price.

Examples of these downtown buildings include the Ames Building (Charles Bebb, 1914, demolished), a block from the subject building at 2<sup>nd</sup> Avenue and Stewart Street; the highly elaborate 1119 4<sup>th</sup> Avenue (1922) closer to the central business district; and the Tyee Building (1925), a block from the subject building at 4<sup>th</sup> Avenue and Stewart Street.

Other examples include the Broderick Building (John Graham, Sr., 1922), Liberty Building (Nevins and Horrocks, 1924), Mann Building/Embassy Theater (Henry Bittman, 1926) and the Pande Cameron Building (Henry Bittman, 1928, demolished). Similar extant two-story, commercial block buildings that are partially decorated with terra cotta ornament include the S.J. Holmes Building (J. Lister Holmes, 1924); Jordan Building (Lawton & Moldenhour, 1920) and the Colony Club (John Creutzer, 1928).

# D. The architect, Charles Lyman Haynes

The designer of the subject building's original 1921 construction, and its 1924 renovation, was Charles L. Haynes, a prolific architect during a period of economic expansion in Seattle from 1910 to 1930. Typical of many architects at the time, he designed a wide variety of building types (including other automobile-related structures, like the subject building), in a wide variety of eclectic styles. He was best known for his projects during the 1920s; the subject building would have been a midcareer commission. Haynes is sometimes confused with Charles A. Haynes, an architect practicing

<sup>&</sup>lt;sup>29</sup> "Downtown Commercial Core" historic context statement, City of Seattle Department of Neighborhoods. 2006, p. 28.

<sup>&</sup>lt;sup>30</sup> "Summary for 1119 4th Avenue," Seattle Department of Neighborhoods Historic Resources Survey database, 2006.

at about the same time in Aberdeen, Washington. 31 [See Figs. 62-72 for other work by architect Charles L. Haynes]

Charles L. Haynes was born in Santa Cruz, California, in 1870, but there is little available information about his early years or his education. He was practicing architecture in San Francisco by 1900, and worked there for San Francisco architect Alexander A. Cantin (1874-1964) for a time.

In 1907, he moved to Seattle to establish the Seattle office of Haynes & Cantin with his former employer, but this partnership did not last, and by 1908 was in private practice. He appears to have immediately received work upon his arrival in Seattle, in a range of commercial and residential building types. A newspaper article from April 1908 noted nine houses, a three-story apartment building, and a hotel/store building by Haynes already under construction, valued at \$84,000 in total. Some of his work was related to adapting buildings to new grades during extensive regrading of downtown streets at that time. 32 Other early work by Haynes includes a factory and wharf for the Pacific Ammonia and Chemical Company (1908, demolished) at Northlake Way and Blewett Street, and a home near Volunteer Park for Robert P. Greer (1910), the director of that company, at 1052 E. Galer; 33 the Hotel Hudson (1909, altered) at 515 7th Avenue South; and the Reliance Hospital (1910)—originally commissioned as a store and apartment building for a Mrs. M. Fitzpatrick—at 416 12th Avenue South. 34

By 1911, Haynes's commissions expanded to other commercial and institutional building types. On Capitol Hill, he designed the Packard Automotive Showroom (1911, altered) at 1205 East Pine Street and the Tyson Oldsmobile Company / Lozier Building (1912) at 905 East Pike. He submitted a design in 1912 for the competition for the Masonic Temple at the corner of East Pine and Harvard Avenue. While he lost the winning design to the architecture firm of Saunders & Lawton, his second-prize-winning proposal placed higher than the other entrants in the competition, which included some of Seattle's most well-established and best-regarded architects: Bebb & Mendel, Julian Everett, Daniel Huntington, Harlan Thomas, and Theodore Buchinger, 35

Haynes was capable of designing competently in a number of historicist styles, a skill which was to serve him well when he was hired as the official architect of the Hunter Tract Improvement Company, the developer of the Madison Park neighborhood. 36 The seventy-block area was platted in 1907, and Haynes first designs for that neighborhood appear to have occurred around 1912. Many prominent Seattle architects designed homes there, but Haynes is estimated to have designed over one hundred, including the Robert B. Kellogg house (1912) at 2701 Mt. St. Helens Place, the Hunter Improvement Company house (1913) at 2855 Mt. Rainier Drive, and the Frank Buty house (1915) at 3704 South Ridgeway Place. 37

<sup>&</sup>lt;sup>31</sup> Biographical information based largely on "Charles L. Haynes," "Architects biographies," by Michael Houser, State Architectural Historian, Washington State Department of Archaeology and Historia Preservation, April 2012. http://www.dahp.wa.gov/learn-and-research/architect-biographies/charles-l-haynes. Unlike previous biographies, Houser's more recent research was able to differentiate Charles L. Haynes' works from Charles A. Haynes, another Washington State architect operating at about the same time. See also Kathryn Krafft and Michael Houser, "Haynes, Charles Lyman," in Ochsner, p. 443.

<sup>&</sup>lt;sup>32</sup> "Building activity continues," The Seattle Times, April 5, 1908, p. 31. Haynes designed the commercial first floor under the Wayne Apartments (a "regrade hybrid" building), a designated Seattle landmark.

<sup>33 &</sup>quot;Summary for 1052 E Galer Street," Seattle Department of Neighborhoods Seattle Historical Sites database, 2005.

<sup>&</sup>lt;sup>34</sup> "Reliance Hospital," HistoryLink.org essay 9078, by Brendan Jonathan Harrison, September 10, 2009, www.historylink.org.

<sup>35 &</sup>quot;Saunders & Lawton take Masonic plum," The Seattle Times, March 27, 1912, p. 17.

<sup>&</sup>lt;sup>37</sup> Kathryn Krafft and Michael Houser, "Haynes, Charles Lyman," in Ochsner, p. 443.

Another residential design, a Prairie-style house (1913) for Margaret Calvert at 1809 10<sup>th</sup> Avenue East on Capitol Hill, was widely published and increased Haynes' commissions for additional residential work. A semi-residential work from this period was the Tudor-style Kappa Sigma house (1914) at 5004 17<sup>th</sup> Avenue NE, for one of the oldest fraternities affiliated with the University of Washington. An example of a wood-clad Colonial Revival style home from this period is the Frank and Ora Helt house (1918, altered) at 2712 Broadway Avenue East in the National Register's Roanoke Park historic district. <sup>38</sup>

In 1919, when Washington State began requiring architectural licensure, Haynes received license no. 73 under the grandfather clause. <sup>39</sup> During the 1920s, Haynes designed several significant commercial buildings and apartment buildings, including the subject building in 1921. These projects included the new home for the Butterworth Mortuary (1922) at the prominent corner of Melrose Avenue and Pine Street; and the Farmer's Public Market building (1923, demolished), at Seventh and Westlake Avenues and Virginia Street, not far from the subject building. Another prominent market building by Haynes, the Broadway Market (1928, altered) on Capitol Hill, occupies frontage along an entire city block and features extensive glazing and ornate terra cotta details. Notable apartment buildings by Haynes during the 1920s include the RoyVue (1924) at 615 Bellevue Avenue East and the Dunlap (1929) at 1741 Belmont Avenue East, both on Capitol Hill; the Narada (1925) at 25 West Highland Avenue on Queen Anne Hill; and the Bonair (1925, altered) on the northeast edge of downtown. The RoyVue in particular is notable for an unusually long, brick and terra cotta Gothic Revival elevation extending two-thirds of a block along Bellevue Avenue, and a gracious landscaped interior courtyard accessed through the center entrance breezeway.

Examples of Haynes' work in the 1930s are more difficult to trace. One large commercial project dating to 1930, just at the beginning of the Great Depression, was the eight-story Brooklyn Building in the University District, home to the General Insurance Company (later Safeco).

Haynes resided at 4303 37<sup>th</sup> Avenue NE with his wife Alma and two daughters. Haynes retired around 1940, and died in 1947 in Seattle at age 77.

Below is a non-comprehensive list of Charles L. Haynes primary built works, based on works listed in available biographies:

- 1909 Hotel Hudson
- 1910 Reliance Hospital
- 1910 Robert P. Greer House
- 1910 Wayne Apartments first floor addition
- 1911 Packard Automotive Showroom
- 1911 South Bend Commercial Club in South Bend, Washington
- 1912 Tyson Oldsmobile Company / Lozier Bldg
- 1912 Robert B. Kellogg House (Hunter Improvement Tract)
- 1914 Kappa Sigma Fraternity
- 1915 Frank Buty House (Hunter Improvement Tract)
- 1921 Donohoe Building / Bergman Luggage (also 1924 alterations)
- 1922 Butterworth Mortuary
- 1923 Farmer's Public Market
- 1923 Amelia Hemrich House (Hunter Improvement Tract)
- 1924 Russell Building
- 1924 Roy Vue Apartments

<sup>&</sup>lt;sup>38</sup> O'Connor, p. 20.

<sup>&</sup>lt;sup>39</sup> "Charles L. Haynes," "Architects biographies," by Michael Houser, State Architectural Historian, Washington State Department of Archaeology and Historic Preservation, April 2012.

- 1925 Narada Apartments1925 Bonair Apartments
- 1925 T.A. Davies House
- 1927 RexLand Company Garage/Champion Building
- 1928 Broadway Market
- 1929 Dunlap Apartments
- 1930 Brooklyn Building

#### E. Terra Cotta

Glazed architectural terra cotta is a clay masonry product which was popularized in the late 1800s as a versatile, lightweight, economical, and adaptable alternative to stone. Through the 1930s, the highly sculptural properties of terra cotta allowed designers a wide range of stylistic expressions in building ornament. Weighing a tenth as much as stone, architectural terra cotta is composed of kiln-baked clay which is finished with a protective glaze. Like brick, terra cotta can be molded and fired at high temperatures to achieve hardness and a high durability. Readily shaped into sculptural forms, it offered designers color and textures at a much lower cost than quarried stone.

The product was popularized after the 1871 Chicago fire, when new building codes prompted the specification of unglazed terra cotta as a lightweight, fire-resistant structural element in floor framing systems. Hollow structural terra cotta blocks were thus incorporated into fireproof construction in floors, walls, and ceilings. Soon glazed terra cotta was used as exterior cladding, and was popular in tall buildings, providing fire protection for steel framing, such as the Woolworth Building in New York and the Wrigley Building in Chicago. In Seattle, examples of skyscrapers clad in terra cotta include the Alaska Building (1904) and Smith Tower (1914). However, the material was commonly used as ornament for smaller commercial buildings or apartment houses.

In Seattle, several terra cotta manufacturers operated during the period of the 1910s-1920s, including the Northern Clay Company and the Denny-Renton Clay & Coal Company. In 1925, the Gladding-McBean Company, a firm based in California, purchased both companies, thereby becoming one of the largest producers of terra cotta in the country. <sup>40</sup>

In the postwar period of the 1940s and 1950s, terra cotta fell out of favor and production began to slow dramatically. Newer materials being developed were less expensive, and Modern trends in architecture began to eschew ornamentation of any kind.

#### F. Spanish Eclectic style

The building was designed as an automobile dealership service garage and showroom in the Spanish Eclectic style, with the primary elevations originally clad entirely in glazed terra cotta, and built in 1921. The style derives from the more rigorous Spanish Colonial Revival style, but with a freer use and invention of ornamental elements. The Spanish Colonial Revival style developed as an extension of the Mission Revival style. <sup>41</sup> [See Figs. 73-87 for images related to the style]

<sup>&</sup>lt;sup>40</sup> Aldredge, p. 17.

<sup>&</sup>lt;sup>41</sup> Some sources, such as Marcus Whiffen's style guide American Architecture Since 1780, subdivide the Spanish-colonial heritage styles as Mission Style, Pueblo Style, and Spanish Colonial Revival, each with similar but slightly different characteristic features. In general, to Whiffen, the Mission and Pueblo styles embody a simpler architecture, somewhat reliant on blocky massing, while Spanish Colonial Revival tends towards more elaborate ornamentation. The Washington State Department of Archaeology and Historic Preservation's online style guide recognizes a slightly different "Mission"

Mission Revival developed beginning around the 1880s in California, after several architects there sought inspiration in the colonial history of the western United States as the basis for architectural design, rather than continuing to "import" and use the seemingly out-of-place English Colonial Revival architecture of the eastern United States. Influences included a broad range of buildings, from the occasionally ornate 18th century Spanish Franciscan order mission churches (which themselves were derived from earlier Spanish baroque and renaissance architecture in Europe) to the modest adobe dwellings of the Southwest. 42

The first widespread notice of the Mission Revival style was gained with the construction of the California State Building at the Chicago Columbian Exposition in 1893. In the Pacific Northwest, the style was particularly popularized by its widespread use in the 1905 Lewis & Clark Centennial Exposition buildings in Portland, Oregon.

Mission Style buildings typically include the following features: Arched openings, either round or segmented; low-pitched hipped or gable tile roofs and pent-roofs with exposed rafters and deep overhangs; and scalloped or curvilinear shaped parapets. Exteriors are generally stucco, but examples in brick, wood, and stone can be found. 43

Mission Style quickly became popular in the western states but could be found nationwide. It was used in a variety of building types, including churches, train stations, club buildings, commercial buildings, and especially single family houses. In Seattle, it was popular from about 1900 to 1920; excellent examples are the LaCrosse Apartments (1907) at 302 Malden Avenue E., and the L'Amourita Apartments (1909) at 2901 Franklin Avenue E. 44 Early on, the style sometimes began to merge with Arts & Crafts movement, resulting in an emphasis on simple forms, little superfluous decoration, and emphasis on the quality of materials. In rare instances, highly simplified applications of the Mission Style appear as a kind of stark, stripped-down pre-Modernism. 45

At the other extreme, some builders and architects chose to focus on the ornamental possibilities of the Spanish Colonial architectural inheritance in the west. In 1915, the buildings of the Panama-California Exposition in San Diego were designed in a highly elaborate mode, tapping the Spanish architectural baroque Plateresque and Churrigueresque styles, Spanish Gothic, Moorish, and Spanish Renaissance elements found in both Spain and its colonies. After 1915, this Spanish Colonial Revival style became very popular in California, the western United States, and Florida during the 1920s, through the 1930s. 46

According to Marcus Whiffen's style guide American Architecture Since 1780, characteristic features of the Spanish Colonial Revival style include the low-pitch red-tiled roofs of Mission Style, but also flat roofs with tiled parapets. Arches, though frequently used, are not as universally used as in the Mission Style, and houses may lack them entirely. Walls are plastered or stuccoed, and doorways or window openings may be flanked by columns or pilasters, or otherwise be the focus of considerable carved or cast ornament. Balconies with railings are common, as are wrought iron or

<sup>45</sup> Whiffen, p. 216.

<sup>46</sup> Whiffen, pp. 226-228.

Revival," with associated "Monterey Revival" and "Pueblo Revival." For its part, the City of Seattle Historic Preservation Office historic resources survey database recognizes "Spanish-Eclectic," "Spanish-Mission," and "Spanish-Mediterranean"

<sup>&</sup>lt;sup>42</sup> Whiffen, pp. 213-216 and 225-234; and "Mission Revival, 1890-1930," Washington State Department of Archaeology and Historic Preservation (DAHP), Architectural Style Guide, https://dahp.wa.gov/historic-preservation/historicbuildings/architectural-style-guide/mission-revival.

<sup>&</sup>lt;sup>43</sup> "Mission Revival, 1890-1930," Washington State Department of Archaeology and Historic Preservation (DAHP), Architectural Style Guide.

<sup>&</sup>lt;sup>44</sup> Swope, p. 186.

carved wood details, such as window grilles. Windows often vary in size, and may be asymmetrically disposed on an elevation, with broad expanses of solid wall between. <sup>47</sup> High-style buildings might include towers or tower-like forms, or decorative colorful glazed tiles. In 1920s Los Angeles, the style was associated with glamorous Hollywood mansions. <sup>48</sup>

In Seattle, the Spanish Colonial Revival style was relatively popular but usually employed less extravagantly than can be found in California. Designers in Seattle generally employed a freer, "Spanish Eclectic" style reflecting a looser use of Spanish-Colonial-derived ornamental details to create a pleasing façade. Spanish Eclectic buildings in Seattle are often found as single family homes or apartment buildings from 1915 to about 1940. 49 Examples of apartment buildings include the Hacienda Court (1925) at 1025 Summit Avenue; 2345 Franklin Avenue E. (1925); Morris Apartments (1926) at 2107 5th Avenue N.; La Quinta (1927) at 1710 E. Denny Way; El Monterey (1928) at 4204 11th Avenue E.; Villa Costella (1929) at 348 W. Olympic Place; and El Cerrito (1931) at 608 E. Lynn Street. Elaborate examples include the Piedmont/Tuscany Apartments (1928) at 1215 Seneca Street, and the LaFlor Apartments (1929) at 323 16th Avenue.

Commercial examples of buildings which can be categorized as Spanish Eclectic include the following:

- Metropolitan Printing Press Company/Brasa building (1923, George Wellington Stoddard) at 2107 3<sup>rd</sup> Avenue, a Seattle landmark;
- Republic Building/Melrose Tower (1927, Lawton & Moldenhour), at 1511 3<sup>rd</sup> Avenue, an example of the style applied to a high-rise building;
- Seville Building (1929, George Wellington Stoddard, altered) at 2226 3rd Avenue;
- Fashioncraft Building (1929, Henry Bittman) at 2022 Boren Avenue, a Seattle landmark.

There were several large automobile-related buildings designed in the Spanish Eclectic style, like the subject building, during the 1920s. These include:

- Eldridge Buick (1926, Schack Young & Myers, altered) at 4501 Roosevelt Way, which originally featured two typically Spanish baroque entry surrounds, but also Italian Renaissance ornament, and so begins to blur into a broader category of the Mediterranean Eclectic style.
- W.L. Eaton Dodge automobile dealership (1927-28, The Austin Company, altered), 1110 East Pine Street.<sup>50</sup>
- White Garage (1928, Henry Bittman) adjacent to the subject building at 1915 3<sup>rd</sup> Avenue, a Seattle landmark.
- American Automobile Company Chrysler automobile dealership, later the Stan Sayres
   Chrysler-Plymouth dealership (1928-29, Earl Morrison, demolished), filling half a city block
   at the prominent corner of Harvard Avenue and Madison was an excellent example of
   Spanish Eclectic design until it was demolished in the late 1960s.<sup>51</sup>

The subject building's Spanish Eclectic features include arched openings, red tile pent roof at the parapet, and the shaped parapets at building corners. The shaped parapets, arched lower window, squared and enframed upper window, and projecting vertical elements all serve to create the appearance of tower-like elements at building corners.

\_

<sup>&</sup>lt;sup>47</sup> Whiffen, p. 225.

<sup>&</sup>lt;sup>48</sup> Swope, p. 187.

<sup>&</sup>lt;sup>49</sup> Swope, p. 186.

<sup>&</sup>lt;sup>50</sup> "The new home of W.L. Eaton," Seattle Times special section, January 4, 1928.

<sup>&</sup>lt;sup>51</sup> "Plan new structure for Chrysler home," Seattle Times, September 30, 1928, p. 2; and Dorpat, Paul, "Seattle Now & Then: Stan Sayres on Broadway," PaulDorpat.com, August 3, 2013.



#### V. BIBLIOGRAPHY and SOURCES

Aldredge, Lydia S., et al. *Impressions of Imagination : Terra-Cotta Seattle.* Allied Arts of Seattle, 1986.

Bagley, Clarence. *History of Seattle from the earliest settlement to the present, Vol. 3.* Chicago: S. J. Clarke Publishing Company, 1916.

City of Seattle Department of Construction and Inspections, Microfilm Library, permit records and drawings, and parcel data. www.seattle.gov.

City of Seattle Department of Neighborhoods, Historic Resources Survey database, www.seattle.gov/neighborhoods/preservation/historicresources.

City of Seattle Department of Neighborhoods. "Downtown Commercial Core" neighborhood context statement, pp. 7-33, undated but c.2000. http://www.seattle.gov/neighborhoods/preservation/contextstatements.htm.

"Crocker-Langley San Francisco Directory." *Crocker-Langley San Francisco Directory*, 1904, p. yr.1904/05.

D.A. Sanborn. *Sanborn Fire Insurance Maps*. Seattle, Washington (various dates) maps accessed from Seattle Public Libraries, online. www.spl.org.

The Henry Ford Museum, Collections and Research, Dearborn, Michigan. www.thehenryford.org.

HistoryLink, the Online Encyclopedia to Washington State History. www.historylink.org.

Howard, Spencer, and Katie Pratt. Northwest Vernacular Inc. "Mount Baker Park Historic District," National Register of Historic Places registration form, January 2018.

King County Assessor's Records, at Puget Sound Regional Archives, at Bellevue Community College, Bellevue. WA.

King County Parcel Viewer website. www.metrokc.gov/gis/mapportal/Pviewer main.

Krafft, Katheryn H., Krafft & Krafft Architecture, and Allison LaFever. "Securities Building," Seattle Landmark Nomination report, undated (2007?).

Kroll Map Company Inc., "Kroll Map of Seattle," various dates.

Michelson, Alan, ed. PCAD (Pacific Coast Architecture Database), University of Washington, Seattle, www.pcad.org.

Ochsner, Jeffrey Karl, ed. *Shaping Seattle Architecture: A Historical Guide to the Architects.* Seattle: University of Washington Press, 2014.

O'Connor, Erin, Lee O'Connor, and Cheryl Thomas, Friends of Roanoke Park (Seattle). "Roanoke Park Historic District, National Register of Historic Places Registration Form," Washington State Department of Archaeology and Historic Preservation, March 2009.

Phelps, Myra L., et al. *Public Works in Seattle : a Narrative History [of] the Engineering Department, 1875-1975.* 1st ed., Seattle, Seattle Engineering Dept., 1978.

R.L. Polk and Company. Polk's Directory to the City of Seattle. Seattle: various dates.

Roth, Leland M. A Concise History of American Architecture. New York: Harper & Row, 1979.

*The Seattle Times* newspaper. Seattle, Washington. Includes previous incarnations as *The Seattle Press Times*, *The Seattle Daily Times*, and *The Seattle Sunday Times*. Searchable database available through the Seattle Public Library.

Sheridan, Mimi. "Belltown Historic Context Statement and Survey Report," Seattle Department of Neighborhoods, Historic Preservation Program, November 2007.

Stoddard, William, et al. *History of the Great Northwest and Its Men of Progress: a Select List of Biographical Sketches and Portraits of the Leaders in Business, Professional and Official Life.* Minneapolis Journal, 1901.

Swope, Caroline T. Classic Houses of Seattle. Portland, Oregon: Timber Press, 2005.

Tobin, Caroline, and Artifacts Consulting, Inc., "Mount Baker Historic Context Statement," for the City of Seattle Department of Neighborhoods, May 2004.

Whiffen, Marcus. American Architecture Since 1780. Cambridge, Massachusetts: MIT Press, 1969.

Williams, David B. *Too High and Too Steep: Reshaping Seattle's Topography.* Seattle: University of Washington Press, 2015.

# VI. LIST OF FIGURES

Current and historic maps and aerial photos	00
Fig. 1 – Map of the immediate neighborhood in 2017.	30
Fig. 2 – Neighborhood aerial photo; subject site indicated by arrow. (Google Maps 2018)	30
Fig. 3 – Aerial view of site; subject parcel indicated by red box. North is up. (SDCI)	31
Current images of the subject building	
Fig. 4 – Context: View south on 3 <sup>rd</sup> Avenue from Virginia Street.	31
Fig. 5 – Context: View west on Stewart; subject building indicated by arrow.	32
Fig. 6 – Context: View east on Stewart; subject building indicated by arrow.	32
Fig. 7 – South and east elevation	33
Fig. 8 – South elevation (Stewart Street)	33
Fig. 9 – East elevation (3 <sup>rd</sup> Avenue)	34
Fig. 10 – East elevation (3 <sup>rd</sup> Avenue), south part	34
Fig. 11 – South elevation, detail of first bay	35
Fig. 12 – South elevation, detail of second bay	35
Fig. 13 – South elevation, detail of third bay, with c.1980s stucco finish at lower part	36
Fig. 14 – East elevation, detail of sixth bay, upper part.	36
Fig. 15 – East elevation, detail of sixth bay, lower part	37
Fig. 16 – East elevation, detail of sixth bay, upper part.	37
Fig. 17 – East elevation, detail of fifth bay, lower part, showing non-original storefront, typical	38
Fig. 18 – East elevation, detail of third and fifth bays, lower part, showing non-original doors	38
Fig. 19 – West elevation (alley), view north	39
Fig. 20 – West elevation (alley), view south	39
Fig. 21 – West elevation (alley), detail of windows and openings	40
Fig. 22 – Interior, first floor, bar/restaurant at first and second bays on Stewart Street	40
Fig. 23 – Interior, first floor, luggage store at corner of Stewart & 3rd	41
Fig. 24 – Interior, first floor, luggage store at corner of Stewart & 3rd	41
Fig. 25 – Interior, first floor, luggage store at corner of Stewart & 3rd	42
Fig. 26 – Interior, first floor, luggage store at corner of Stewart & 3 <sup>rd</sup> , detail of window	42
Fig. 27 – Interior, first floor, former restaurant at fifth and sixth bays on 3 <sup>rd</sup> Avenue	43
Fig. 28 – Interior, first floor, former restaurant at fifth and sixth bays on 3 <sup>rd</sup> Avenue	43
Fig. 29 – Interior, stairway to second floor, at third bay on 3 <sup>rd</sup> Avenue	44
Fig. 30 – Interior, second floor, showing south elevation windows (Stewart Street)	44
Fig. 31 – Interior, second floor, view towards middle of building	45
Fig. 32 – Interior, second floor, showing east elevation windows (3 <sup>rd</sup> Avenue)	45
Fig. 33 – Interior, second floor, detail of post and beam	46
Fig. 34 – Interior, second floor, typical corridor with skylight	46
Fig. 35 – Interior, second floor, alley side showing repair at location where roof collapsed.	47
Historic images of the neighborhood	
Fig. 36 – 1884 view of downtown northward along Front Street (later 1st Avenue), from Yesler Way.	48
Fig. 37 – 1884 bird's eye map detail of Belltown.	48
Fig. 38 – 1898 view of the Bellevue Hotel, Austin Bell, and Barnes Buildings at First and Battery.	49
Fig. 39 – 1891 view northward on 3 <sup>rd</sup> Avenue from downtown, towards the Denny Hotel	49
Fig. 40 – 1891 view southward towards downtown from the Denny Hotel on Denny Hill.	50
Fig. 41 – Circa 1905 view towards the Denny/Washington Hotel during demolition.	50
Fig. 42 – 1905 Sanborn Fire Insurance map showing Denny/Washington Hotel;	51
Fig. 43 – The New Washington Hotel (aka Josephinum Apts) under construction, c.1907-08,	51
Fig. 44 – Circa 1910 view of the Denny Regrade after regrading to 5 <sup>th</sup> Avenue was completed.	52
Fig. 45 – Baist Map of 1912, showing the development of north downtown retail core.	52 52
Fig. 46 – "Seattle's coming retail and apartment-house district," by B. Dudley Stewart	53
Fig. 47 – Context: 1936 view south on 3 <sup>rd</sup> towards the subject site. (Paul Dorpat)	53
Fig. 48 – Context: Security Public Market (1929, altered) view in 1937,	54
1 15. 10 Control Decurity I upine triainet (10%0, aittieu) view iii 1001,	04

Fig. 49 – Michael Dona	e original building owners and occupants hoe (1861-1910), and Anna Meloy Donahoe (1870-1936). rst in 1922, and William L. Hughson in 1923.	54 55
	hen the Alfred G. Ayerst Ford Dealership was the original tenant. fter Ayerst was bought out by the William L. Hughson Ford agency. sor photo	55 55 56 57
Fig. 56 – Comparable b Fig. 57 – Comparable b Fig. 58 – Comparable b Fig. 59 – Comparable b Fig. 60 – Comparable b	uildings: White Motor Company (Julian Everett, 1918) uildings: Packard Automobile dealership (Louis Svarz, 1920) uildings: Boone & Co. Pontiac dealership (1925, altered) uildings: Pacific Ford McKay dealership (Harlan Thomas, 1922-25, altered) uildings: Ames Building (Charles Bebb, 1914, demolished), uildings: 1119 4th Avenue (1922) uildings: Tyee Building (1925),	57 58 58 59 59 60 60
Fig. 63 – Charles L. Hay Fig. 64 – Charles L. Hay Fig. 65 – Charles L. Hay Fig. 66 – Charles L. Hay Fig. 67 – Charles L. Hay Fig. 68 – Charles L. Hay Fig. 69 – Charles L. Hay Fig. 70 – Charles L. Hay Fig. 71 – Charles L. Hay	chitect ynes: Hotel Hudson (1909) and Reliance Hospital (1910). (DON and tax assessor) ynes: Robert P. Greer house (1909) and Kappa Sigma Fraternity (1914). ynes: Packard Automobile showroom (1911). (PSRA) ynes: Tyson Oldsmobile Company / Lozier Building (1912). (DON) ynes: Hunter Improvement Tract houses (c.1913-1919). (DON) ynes: Butterworth Mortuary (1922). (MOHAI) ynes: RoyVue Apartments (1924). (DON) ynes: Narada Apartments (1925). (Wikimapia) ynes: Dunlap Apartments / Emerald Arms (1926), ynes: Broadway Market (1928, altered). (PSRA) ynes: The Brooklyn Building (1930, destroyed).	61 61 62 62 63 63 63 64 64
Fig. 74 – California Stat Fig. 75 – Lewis & Clark Fig. 76 – Mission Revive Fig. 77 – Mission Revive Fig. 78 – (Three images Fig. 79 – Spanish Colon Fig. 80 – Spanish Colon Fig. 81 – (Left) Metropo Fig. 82 – Fashioncraft Fig. 83 – Seville Buildin Fig. 84 – Eldridge Buick Fig. 85 – (Two images) Fig. 86 – (Two images)	above) Spanish Colonial missions; te Building at the Chicago Columbian Exposition in 1893. Centennial Exposition in Portland, Oregon, in 1905. ral: L'Amourita Apartments (1909), at 2901 Franklin Avenue E. al: 4201 Brandon Street (1927), a typical single family house example. s) Panama-California Exposition in San Diego, California, in 1915. nial Revival: 1215 Shenandoah Street (1929), a typical single family house example nial Revival: La Flor Apartments (1929), 323 16th Avenue. olitan Printing Co. (1923); (Right) Republic/Melbourne Tower (1927). (DON) Building (1929, Henry Bittman) at 2022 Boren Avenue. (DON) ng (1929, G.W. Stoddard) at 2226 3rd Avenue. (DON) k (1926, Schack Young & Myers, altered) at 4501 Roosevelt Way. W. L. Eaton Dodge dealership (1927-28) at 1110 E. Pine Street. White Garage (1928, Henry Bittman) at 1915 3rd Avenue. s) American Automobile Co./Stan Sayres dealership (1929, demolished),	65 66 66 67 67 68 69 70 70 71 71 72 73
Note: The abbreviations below DON MOHAI PSRA SDCI SMA UWSC	w are used in source citations for the following figures and images: Department of Neighborhoods, Seattle Historic Building Inventory Museum of History and Industry Puget Sound Regional Archives, historic tax assessor photo Seattle Department of Construction and Inspections Seattle Municipal Archives University of Washington Special Collections	

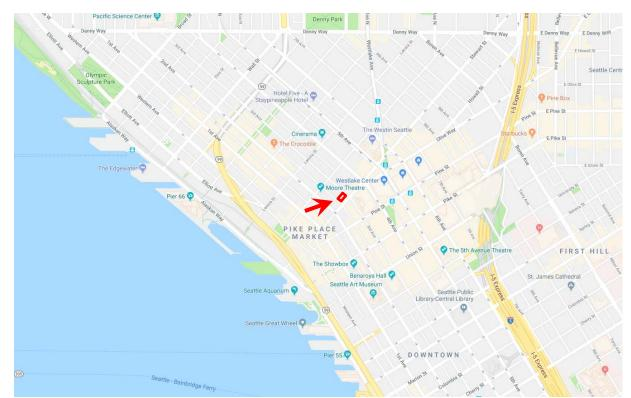


Fig. 1 - Map of the immediate neighborhood in 2017. North is up. Subject site indicated by red box and arrow. (Google Maps)

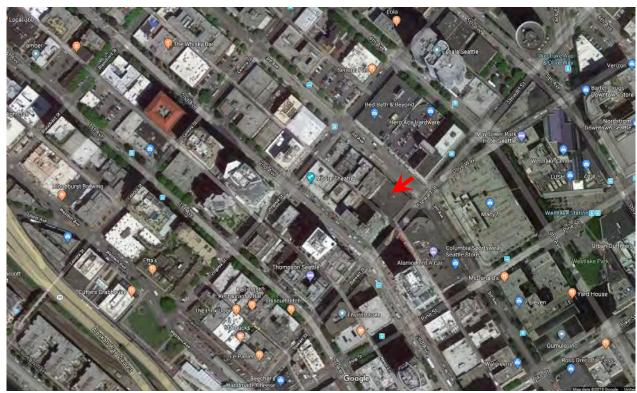


Fig. 2 – Neighborhood aerial photo; subject site indicated by arrow. (Google Maps 2018)



Fig. 3 — Aerial view of site; subject parcel indicated by red box. North is up. (SDCI) For purposes of the report,  $3^{\rm rd}$  Avenue is considered north-south, and Stewart east-west.



Fig. 4 – Context: View south on 3<sup>rd</sup> Avenue from Virginia Street.



Fig. 5 – Context: View west on Stewart; subject building indicated by arrow. Macy's/Bon Marche visible at left; Securities Building at right.



Fig. 6 – Context: View east on Stewart; subject building indicated by arrow. Josephinum Apartments visible at left.



Fig. 7 – South and east elevation





Fig. 9 – East elevation (3<sup>rd</sup> Avenue)



Fig. 10 – East elevation (3<sup>rd</sup> Avenue), south part





Fig. 11 – South elevation, detail of first bay





Fig. 12 – South elevation, detail of second bay





Fig. 13 – South elevation, detail of third bay, with c.1980s stucco finish at lower part




Fig. 14 — East elevation, detail of sixth bay, upper part. Window dates to between 1923 and 1937, likely installed during 1924 alterations.



Fig. 15 – East elevation, detail of sixth bay, lower part



Fig. 16 — East elevation, detail of sixth bay, upper part. Window dates to between 1923 and 1937, likely installed during 1924 alterations.



Fig. 17 – East elevation, detail of fifth bay, lower part, showing non-original storefront, typical





Fig. 18 – East elevation, detail of third and fifth bays, lower part, showing non-original doors with decorative features



Fig. 19 – West elevation (alley), view north




Fig. 20 – West elevation (alley), view south





Fig. 21 – West elevation (alley), detail of windows and openings



Fig. 22 – Interior, first floor, bar/restaurant at first and second bays on Stewart Street




Fig. 23 – Interior, first floor, luggage store at corner of Stewart & 3rd



Fig. 24 – Interior, first floor, luggage store at corner of Stewart & 3rd



Fig. 25 – Interior, first floor, luggage store at corner of Stewart & 3rd



Fig. 26 – Interior, first floor, luggage store at corner of Stewart & 3<sup>rd</sup>, detail of window




Fig. 27 – Interior, first floor, former restaurant at fifth and sixth bays on 3<sup>rd</sup> Avenue



Fig. 28- Interior, first floor, former restaurant at fifth and sixth bays on  $3^{\rm rd}$  Avenue




Fig. 29 – Interior, stairway to second floor, at third bay on 3<sup>rd</sup> Avenue



Fig. 30 – Interior, second floor, showing south elevation windows (Stewart Street)




Fig. 31 – Interior, second floor, view towards middle of building



Fig. 32 – Interior, second floor, showing east elevation windows (3<sup>rd</sup> Avenue)



Fig. 33 – Interior, second floor, detail of post and beam



 $Fig.\ 34-Interior, second\ floor,\ typical\ corridor\ with\ skylight$ 



Fig. 35 – Interior, second floor, alley side showing repair at location where roof collapsed.




Fig. 36 – 1884 view of downtown northward along Front Street (later 1st Avenue), from Yesler Way. Belltown lay on the other side of Denny Hill, in the distance. The turreted building in the center is not the Bellevue Hotel in Belltown, but rather the Frye Opera House at Marion Street. (www.pauldorpat.com)



Fig. 37 – 1884 bird's eye map detail of Belltown.

The large structure at center is the Bellevue Hotel, built at the corner of Battery Street and Front (First Avenue) by William Bell to attract commercial activity to the neighborhood.

(www.pauldorpat.com)



Fig. 38 – 1898 view of the Bellevue Hotel, Austin Bell, and Barnes Buildings at First and Battery. The hotel was constructed in 1883, while the other two (which almost appear here as one building to the right of the hotel) were constructed in 1889. (UWSC SEA2661)



Fig. 39 – 1891 view northward on 3<sup>rd</sup> Avenue from downtown, towards the Denny Hotel on Denny Hill. (UWSC WAR0135)



Fig. 40-1891 view southward towards downtown from the Denny Hotel on Denny Hill. Visible are  $3^{rd}$  Avenue at left, and  $2^{nd}$  Avenue at right. The church at lower left corresponds today to the McDonald's restaurant at the southeast corner of  $3^{rd}$  and Pine Street. (Paul Dorpat)




Fig. 41 – Circa 1905 view towards the Denny/Washington Hotel during demolition. 3<sup>rd</sup> Avenue is yet to be cut through. The building corner at lower right corresponds now to the southwest corner of the Macy's/Bon Marche department store. (Paul Dorpat)

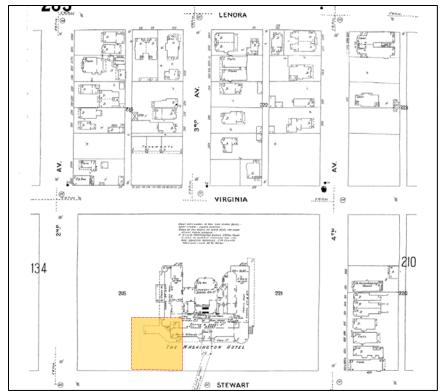


Fig. 42-1905 Sanborn Fire Insurance map showing Denny/Washington Hotel; approximate subject site indicated by shaded box. North is up.



Fig. 43 – The New Washington Hotel (aka Josephinum Apts) under construction, c.1907-08, with regrading of Denny Hill still underway east of it. This would have been the surrounding conditions when Michael Donahoe bought the subject site.




Fig. 44 – Circa 1910 view of the Denny Regrade after regrading to 5<sup>th</sup> Avenue was completed. Subject site approximately indicated by arrow. (Paul Dorpat)

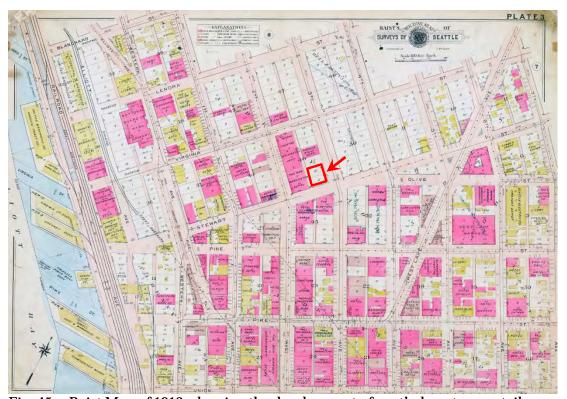


Fig. 45 – Baist Map of 1912, showing the development of north downtown retail core. North is up. Subject parcel indicated by red box and arrow. The subject building will be constructed in 1920. The empty parcels at upper right had been the location of the recently regraded Denny Hill.



Fig. 46 – "Seattle's coming retail and apartment-house district," by B. Dudley Stewart and artist W. E. Sproat. Subject site is an empty lot surrounded by tall buildings in 1917.



Fig. 47 – Context: 1936 view south on 3<sup>rd</sup> towards the subject site. (Paul Dorpat)



Fig. 48 — Context: Security Public Market (1929, altered) view in 1937, across 3<sup>rd</sup> Avenue and at the other end of the block from the subject site (this view is from 4<sup>th</sup> & Virginia). Originally built as a market, the building contained food sellers and small retail shops. Two parking levels were added in 1959. The much-altered building is today a Bed Bath & Beyond store. (PSRA)






Fig. 49 – Michael Donahoe (1861-1910), and Anna Meloy Donahoe (1870-1936). (Stoddard, p. 491; and 1922 passport image from Ancestry.com)





Fig. 50 – Alfred G. Ayerst in 1922, and William L. Hughson in 1923. Original occupants of the building c.1921-24. (Seattle Times, October 29, 1922 & January 28, 1923)




Fig. 51 - 1921 image, when the Alfred G. Ayerst Ford Dealership was the original tenant. This is the earliest image of the building found. (Seattle Times, October 23, 1921)




Fig. 52 - 1923 image, after Ayerst was bought out by the William L. Hughson Ford agency. (Seattle Times, October 23, 1921)



Fig. 53 – 1937 tax assessor photo (PSRA)




Fig. 54 – 1962 tax assessor photo (PSRA)



Fig. 55 – Comparable buildings: White Motor Company (Julian Everett, 1918) at 11<sup>th</sup> Avenue & Pine Street. Automobile dealership showrooms were frequently ornate and located in prominent locations. This building is clad in terra cotta. (PSRA)




Fig. 56 – Comparable buildings: Packard Automobile dealership (Louis Svarz, 1920) at Pike & Melrose. This building is clad in terra cotta. (Joe Mabel)



Fig. 57 — Comparable buildings: Boone & Co. Pontiac dealership (1925, altered) at Pine & Broadway. This building is clad in terra cotta. (DON)



Fig. 58 – Comparable buildings: Pacific Ford McKay dealership (Harlan Thomas, 1922-25, altered) at Mercer & Westlake, view in 1970. These buildings are clad in terra cotta. (SDOT)




Fig. 59 — Comparable buildings: Ames Building (Charles Bebb, 1914, demolished), this terra cotta clad store-and-office building was located at 2<sup>nd</sup> Avenue & Stewart Street, one block from the subject site. (DON)



Fig. 60 – Comparable buildings: 1119 4<sup>th</sup> Avenue (1922)
This terra cotta building was originally constructed as a store-and-office building. (DON)



Fig. 61 – Comparable buildings: Tyee Building (1925), a terra cotta clad store-and-office building at  $4^{\rm th}$  Avenue & Stewart Street, one block from the subject site. (DON)





Fig. 62 – Charles L. Haynes: Hotel Hudson (1909) and Reliance Hospital (1910). (DON and tax assessor)





Fig. 63 – Charles L. Haynes: Robert P. Greer house (1909) and Kappa Sigma Fraternity (1914). (Both tax assessor photos)



Fig. 64 – Charles L. Haynes: Packard Automobile showroom (1911). (PSRA)



Fig. 65 – Charles L. Haynes: Tyson Oldsmobile Company / Lozier Building (1912). (DON)



Fig. 66 – Charles L. Haynes: Hunter Improvement Tract houses (c.1913-1919). (DON)



Fig. 67 – Charles L. Haynes: Butterworth Mortuary (1922). (MOHAI)



Fig. 68 – Charles L. Haynes: RoyVue Apartments (1924). (DON)



Fig. 69 – Charles L. Haynes: Narada Apartments (1925). (Wikimapia)





Fig. 70 – Charles L. Haynes: Dunlap Apartments / Emerald Arms (1926), at 1741 Belmont Avenue E. The building has some Spanish Eclectic terra cotta details. (DON)



Fig. 71 – Charles L. Haynes: Broadway Market (1928, altered). (PSRA) The building was designed in the Spanish Eclectic style, like the subject building.



Fig. 72 – Charles L. Haynes: The Brooklyn Building (1930, destroyed). (UWSC SEA3550)









Fig. 73 – (Four images above) Spanish Colonial missions; buildings such as these provided inspiration to the Mission Revival, Spanish Colonial Revival, and related styles in the late  $19^{\rm th}$  and early  $20^{\rm th}$  centuries.

(Top Left): Mission Santa Barbara (b.1780s), Santa Barbara, CA; view in 1870s. (Top Right): Mission San Carlos Borromeo (b.1790s), Carmel, CA; view in 1870s. (Lower Left): Our Lady of Light Mission (b.1760s), Santa Fe, NM; view in 1970. (Lower Right): Mission San Xavier del Bac (b.1790s), near Tucson, AZ; view in 2000s.

(All images from Library of Congress, Historic American Buildings Survey, except lower right, from Wikimedia Commons, Jacopo Werther)



Fig. 74 – California State Building at the Chicago Columbian Exposition in 1893. (Wikimedia Commons)



Fig. 75 – Lewis & Clark Centennial Exposition in Portland, Oregon, in 1905. (Oregon History Project, FSDM2)



Fig. 76 – Mission Revival: L'Amourita Apartments (1909), at 2901 Franklin Avenue E.



Fig. 77 – Mission Revival: 4201 Brandon Street (1927), a typical single family house example.





Fig. 78 – (Three images) Panama-California Exposition in San Diego, California, in 1915. (Upper image from BalboaPark.org; lower image a period postcard from Wikimedia Commons)



Fig. 79 – Spanish Colonial Revival: 1215 Shenandoah Street (1929), a typical single family house example. (Zillow, NWMLS)



Fig. 80 — Spanish Colonial Revival: La Flor Apartments (1929), 323 16<sup>th</sup> Avenue. (Zillow, NWMLS)





Fig. 81 – (Left) Metropolitan Printing Co. (1923); (Right) Republic/Melbourne Tower (1927). (DON)



Fig. 82 – Fashioncraft Building (1929, Henry Bittman) at 2022 Boren Avenue. (DON)





Fig. 83 – Seville Building (1929, G.W. Stoddard) at 2226 3rd Avenue. (DON)



Fig. 84 – Eldridge Buick (1926, Schack Young & Myers, altered) at 4501 Roosevelt Way. (Google Streetview)





Fig. 85 – (Two images) W. L. Eaton Dodge dealership (1927-28) at 1110 E. Pine Street. (Upper: PSRA, detail; Lower: Google Streetview in 2015; current exterior paint scheme renders building detail illegible)





Fig. 86 – (Two images) White Garage (1928, Henry Bittman) at 1915 3<sup>rd</sup> Avenue. The structure is a Seattle landmark, and adjacent to the subject building. (DON; SWCA Environmental Consultants)


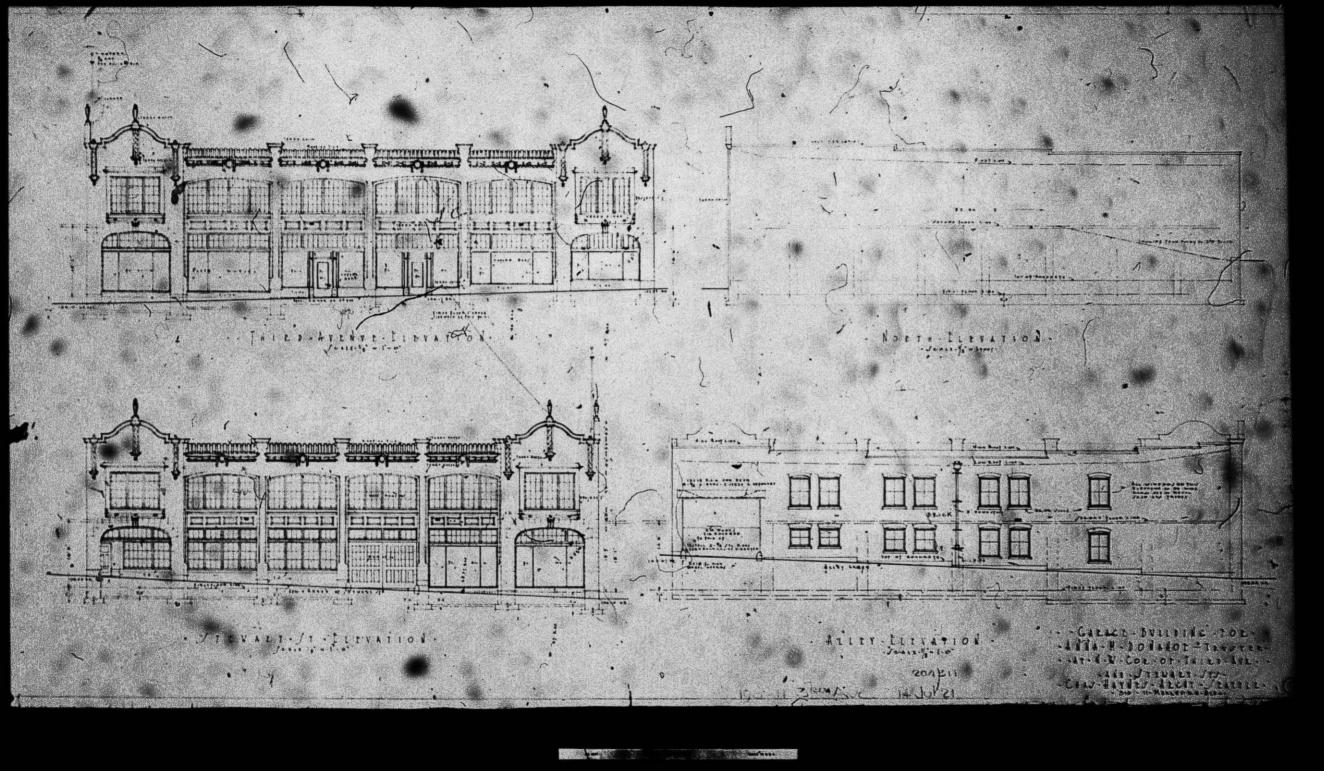








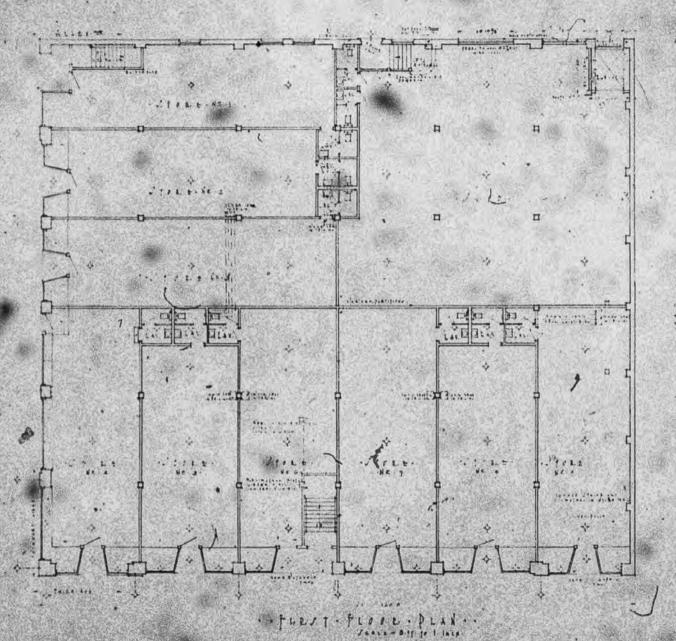
Fig. 87 – (Three images) American Automobile Co./Stan Sayres dealership (1929, demolished), on Harvard Avenue at Madison Street. (Upper one: Seattle Times, September 30, 1928; Lower two: "Stan Sayres on Broadway," Seattle Now & Then, PaulDorpat.com)

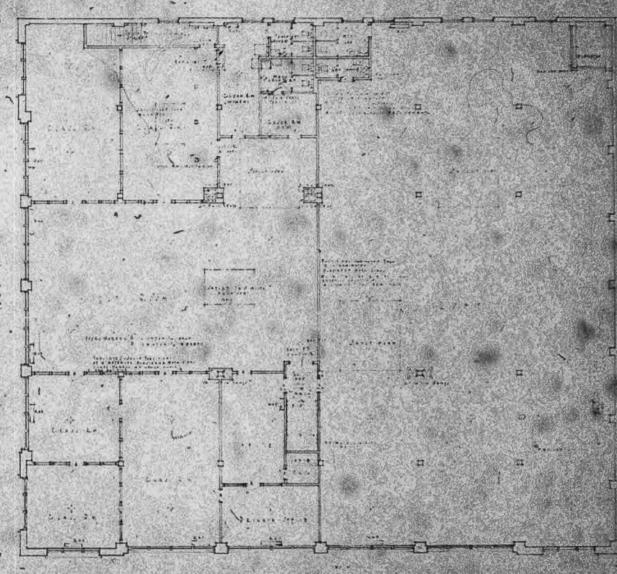


window & 1.16001-1111 · [11) ] · [1001 · ] [11] · Atta M. Johnson-Trans Chip-fight Core of the root of









altalakal respectively

Constitute of the control of the con

2425

